Oklahoma Educational Indicators Program

Profiles 2010 Background & Methodologies



Education Oversight Board

Susan Field, Chairman
Patrick Gilmore, Vice-Chairman
Reed Downey
Millard House II
Sherry Labyer
Ed Petersen
Ami Shafer
Senator John W. Ford
Representative Ann Coody

Office of Accountability

Robert Buswell, Executive Director Jeff Wallace, Assistant Director Jerry (Yu-Chao) Hsieh, Database Design Analyst Dr. Lonnie Melvin, Coordinator

Prepared in Cooperation with:

Oklahoma State Department of Education Oklahoma State Regents for Higher Education Oklahoma Department of Career & Technology Education Oklahoma Office of Juvenile Affairs Oklahoma Tax Commission All Oklahoma Public Schools





Education Oversight Board / Office of Accountability

Susan Field, Chairman • Robert Buswell, Executive Director

May 16, 2011

TO THE CITIZENS OF OKLAHOMA:

It is with great pleasure that we issue "PROFILES 2010," prepared by the Office of Accountability. This series of reports is the yearly capstone for the Oklahoma Educational Indicators Program, a system set forth in the Oklahoma Educational Reform Act of 1990 (House Bill 1017) to assist you in assessing the performance of **your** public schools. "PROFILES 2010" furnishes reliable and valuable information to the public, especially parents, students, educators, lawmakers, and researchers.

"PROFILES 2010" consists of three publications, a "STATE REPORT," a "DISTRICT REPORT," and the "SCHOOL REPORT CARDS." These publications are the result of a collaborative effort headed by the Office of Accountability and include data from the following sources: the Oklahoma State Department of Education, the Oklahoma State Regents for Higher Education, the Oklahoma Department of Career and Technology Education, the Office of Juvenile Affairs, Oklahoma Tax Commission, a school survey administered directly by the Office of Accountability, as well as other sources.

The Education Oversight Board and the Office of Accountability are pleased to be your partners in education and are committed to the improvement of Oklahoma's public education system. We welcome any comments or suggestions that you may wish to offer. Please feel free to call, write, or attend one of the regularly scheduled board meetings.

Sincerely,

Susan Field

Education Oversight Board





TABLE OF CONTENTS

Oklahoma Educational Indicators Program Overview	vii
Introduction & Methodology	ix
Districts Included in this Report (Alphabetical Listing of School Districts in Volumes 1 and 2)	xi
The District Report Layout	XV
The Community Grouping Model	xvii
Explanation of Terms and Data	xix
Appendix A	A1
Index by County	D.1
Appendix B	B1
Index by Community Group	
Appendix C	C1
Breakdown of Expenditures in the Eight Areas	




OKLAHOMA EDUCATIONAL INDICATORS PROGRAM OVERVIEW

"Profiles 2010" is the fulfillment of the reporting requirement of the Oklahoma Educational Indicators Program. The Oklahoma Educational Indicators Program was established in May of 1989 with the passage of Senate Bill 183 (SB 183), also known as the Oklahoma School Testing Program Act. It was codified as Section 1210.531 of Title 70 in the Oklahoma statutes. In this action, the State Board of Education was instructed to "develop and implement a system of measures whereby the performance of public schools and school districts will be assessed and reported without undue reliance upon any single type of indicator, and whereby the public, including students and parents, may be made aware of: the proper meaning and use of any tests administered under the Oklahoma School Testing Program Act, relative accomplishments of the public schools, and of progress being achieved." Also, "the Oklahoma Educational Indicators Program shall present information for comparisons of graduation rates, dropout rates, pupilteacher ratios, and test results in the context of socioeconomic status and the finances of school districts."

In April of 1990, House Bill 1017 (HB 1017), also known as the Oklahoma Educational Reform Act, was signed into law by the Governor. The legislation was reaffirmed by a vote of the people the following year. The portions of the bill most directly affecting the Oklahoma Educational Indicators Program were codified under Oklahoma statutes Title 70, Sections 3-116 through 3-118. Section 3-118 created the Office of Accountability. Section 3-116 created the Education Oversight Board which "shall have oversight over implementation of this act (HB 1017) and shall govern the operation of the Office of Accountability." Section 3-117 provided that the Secretary of Education shall be the chief executive officer of the Office of Accountability and have executive responsibility for the Oklahoma Educational Indicators Program and the annual report required of the Education Oversight Board.

The Secretary of Education, through the Office of Accountability: (1) monitors the efforts of the public school districts to comply with the provisions of the Oklahoma Educational Reform Act and the Oklahoma School Testing Program Act; (2) identifies districts not making satisfactory progress towards compliance; (3) recommends appropriate corrective action; (4) analyzes revenues and expenditures relating to common education, giving close attention to expenditures for administrative expenses; (5) makes reports to the public concerning these matters when appropriate; and (6) submits recommendations regarding funding for education or statutory changes whenever appropriate.

In May of 1996, Section 3-116 and Section 1210.531 of Title 70 were both amended by Senate Bill 416 (SB 416), Sections 1 and 2. Section 1 provided the Education Oversight Board with full control of and responsibility for the Educational Indicators Program. Section 2 placed the Office of Accountability, its personnel, budget and expenditure of funds solely under the direction of the Education Oversight Board.



INTRODUCTION & METHODOLOGY

"Profiles 2010" consists of three components: (1) the State Report, (2) the District Report and (3) individual School Report Cards. Each component of "Profiles 2010" divides the information presented into three major reporting categories: (I) community and environment information, (II) educational program and process information, and (III) student performance information. This methodology is meant to mirror the real-world educational process. Students have a given home and community life, they attend a school with a varied make up of teachers and administrators who deliver education through different processes and programs, and finally, all of these factors come to bear on student performance.

The specific scope of each "Profiles 2010" component is as follows:

State Report: This component contains many tables, graphs, and maps, all with accompanying text, concerning state-level information for the major categories of measurement. The most recent data covers the 2009-10 school year. Wherever possible, tables and graphs will cover multiple years in order that trends may be observed. Also, national comparisons have been added based on data availability and comparability.

<u>District Report</u>: This component contains a two-page spread for each school district in the state and depicts indicator information in graphic and tabular form for the 2009-10 school year.

School Report Cards: This component includes 1,705 individual school report cards. The 2010 School Report Cards include demographic and financial information about the district and specific information about the individual school site. This information includes enrollment counts, achievement test scores, community involvement, information about teachers, and other site-specific information. Each report card also contains space for comments from the school principal. The principal is encouraged to provide information such as scores for any standardized testing conducted beyond the requirements of state law, highlights of a mission or policy that is unique to the school, and recognition of special programs or student and staff achievements. Once the principal has added his or her comments, it is required by state law that they distribute copies of the School Report Card to the parents.

Each of the three components has data organized into three major reporting categories:

- I) The <u>Community Characteristics</u> category includes community and contextual information. It features demographic data from the 2009-10 school year plus data from the most recent U.S. Census for persons residing within the boundaries of the school district. In the District Report, communities have been placed into one of 16 groups based upon the number of students the district serves and based upon a socio-economic indicator. This grouping methodology allows districts to be compared to other districts serving similar communities, as well as to state averages in each of the three reporting sections.
- II) The <u>District Educational Process</u> category includes program and process information. It depicts how each school district delivers education to its students.

III) The <u>Student Performance</u> category provides a broad array of student performance information.

Each of the "Profiles 2010" components reports information using the same three categories and by design are directly comparable. For a comprehensive view of education in a given region of the state, one would start with the State Report, focus more closely by moving to the District Report, and then finally looking at the School Report Cards for information specific to each school within a given district. Each document reports information that is similar between the different levels of operation.

Regarding the gathering of data, the Office of Accountability is the secondary user of the majority of the information presented in the "Profiles 2010" reports. The Office of Accountability relies on agencies such as the Oklahoma State Department of Education, the Oklahoma State Regents for Higher Education, the Oklahoma Department of Career and Technology Education, the Oklahoma Office of Juvenile Affairs, the Oklahoma Tax Commission, and several others to supply the required information in a timely, accurate and usable fashion. The information is then combined across agencies by the Office of Accountability to generate meaningful statewide statistics regarding the educational performance of students. Consequently, the Office of Accountability does not control the methods used to collect, or the categories used to report, the majority of the data presented.

As a general rule, information is reported a year after the fact. Statistics are collected at the close of the school year, and are then verified and analyzed prior to publication. While this process is taking place, there are schools closing and others that are opening. Only those public schools that were open during the reporting period are included in the indicator reports. Finally, because most educational indicators relate to mainstream public school students, the "Profiles 2010" reports exclude information pertaining to alternative schools and special education centers (except where specifically mentioned). For these reasons, some of the statistics included may vary from those reported by the state agency/office charged with collecting the information.

When evaluating education, it is important to remember that no single score, ratio, or measurement can quantify the academic soundness of a state, district, school, or student. The various factors that contribute to the educational process must be evaluated while paying attention to their interrelationship. Complicating this is the fact that people have differing views on what comprises quality education. Some feel small schools with low student-teacher ratios are most important. Others believe facilities and course offerings have the most influence; and yet, others may only be concerned with a particular test score or budgetary expenditure. Therefore, "Profiles 2010" presents a host of meaningful educational statistics, and readers are free to evaluate educational entities based on the factors they feel are most important in the educational process.

DISTRICTS INCLUDED IN THIS REPORT

There were 532 individual districts in Oklahoma during the 2009-10 school year. For this reason, the District Report has been divided into two volumes, Volume 1 reports on districts in counties Adair through Lincoln and Volume 2 reports on those in counties Logan through Woodward. The following tables display the districts in each volume alphabetically followed by the page number on which the report appears.

ALPHABETICAL LISTING OF SCHOOL DISTRICTS IN VOLUME 1 of 2

District	Page	District	Page	District	Page
ACHILLE	35	CALVIN	199	ELK CITY	27
AGRA	260	CAMERON	245	ELMORE CITY-PERNELL	165
ALEX	173	CANEY	17	ENID	160
ALLEN-BOWDEN	122	CANTON	31	ERICK	28
ALTUS	205	CARNEGIE	46	FANSHAWE	246
AMBER-POCASSET	174	CARNEY	261	FARGO	154
ANADARKO	43	CASHION	229	FARRIS	18
ARAPAHO-BUTLER	137	CAVE SPRINGS	2	FELT	92
ARDMORE	64	CEMENT	47	FLETCHER	108
ARKOMA	243	CHANDLER	262	FLOWER MOUND	109
ARNETT	153	CHATTANOOGA	106	FORGAN	25
ATOKA	16	CHEROKEE	14	FORT COBB-BROXTON	49
BALKO	23	CHICKASHA	176	FORT TOWSON	85
BANNER	54	CHISHOLM	157	FOX	66
BEAVER	24	CLEORA	141	FRIEND	177
BELL	1	CLINTON	138	GAGE	155
BENNINGTON	36	COALGATE	101	GARBER	161
BIG PASTURE	114	COLBERT	39	GEARY	32
BINGER-ONEY	44	COLCORD	142	GERONIMO	110
BISHOP	104	COLEMAN	215	GOODLAND	86
BLACKWELL	222	COTTONWOOD	102	GRACEMONT	50
BLAIR	206	COVINGTON-DOUGLAS	158	GRAND VIEW	74
BLUEJACKET	117	CYRIL	48	GRANITE	189
BOISE CITY	91	DAHLONEGAH	3	GRANT	87
BOKOSHE	244	DARLINGTON	56	GREASY	4
BOONE-APACHE	45	DAVENPORT	263	GROVE	143
BOSWELL	84	DEER CREEK-LAMONT	185	GYPSY	126
BRAMAN	223	DEPEW	124	HARMONY	19
BRIDGE CREEK	175	DICKSON	65	HEALDTON	67
BRIGGS	73	DOVER	230	HEAVENER	247
BRISTOW	123	DRUMMOND	159	HENNESSEY	231
BUFFALO	192	DRUMRIGHT	125	HINTON	51
BUFFALO VALLEY	239	DUKE	207	HOBART	235
BURLINGTON	13	DURANT	40	HODGEN	248
CACHE	105	DUSTIN	200	HOLDENVILLE	201
CADDO	37	EL RENO	57	HOLLIS	191
CALERA	38	ELDORADO	208	HOWE	249
CALUMET	55	ELGIN	107	HUGO	88

HULBERT	District	Page	District	Page	District	Page
INDIAHOMA						
ANY						
KANSAS 145 NEWKIRK 225 SPRINGER 70 KELLYVILLE 127 NINNEKAH 180 STERLING 113 KENOOD 146 NOBLE 98 STIGLER 197 KEOTA 194 NORMAN 99 STILWELL 19 KEOTHUM 118 NORWOOD 78 STRATFORD 170 KEYES 93 OAKS-MISSION 149 STRINGTOWN 21 KEYES 76 OILTON 133 STROUD 266 KILDARE 224 OKERENE 233 SWINK 90 KILDARE 224 OKERENE 33 SWINK 90 KILDARE 224 OKERENE 33 SWINK 90 KILDARE 224 OKERENE 33 SWINK 90 KILDARE 225 OLJUSTEE 210 TALIHINA 257 KREMLIN-HILLSDALE 162 PANDA 252 TALOGA 151						
KELLYULLE 127 NINNEKAH 180 STERLING 113 KENWOOD 146 NOBLE 98 STIGLER 197 KETCHUM 118 NORWOOD 78 STRATFORD 170 KEYES 93 OAKS-MISSION 149 STRINGTOWN 21 KEYES 76 OILTON 133 STROUD 266 KIEFER 128 OKARCHE 234 STUART 203 KILDARE 224 OKERENE 33 SWINK 90 KINGFISHER 232 OLUSTEE 210 TALHINA 257 KINGTA 195 OLUSTEE 210 TALHINA 257 KIRGHIN-HILISDALE 162 PANAMA 252 TALOGA 151 LANE 20 PANAMA 252 TALOGA 151 LAVERNE 193 PAOLI 148 TEMPLE 115 LAVERNE 194 PLANIMA 252 TALHINA 254 <tr< td=""><td></td><td></td><td>NAVAJO</td><td></td><td></td><td>256</td></tr<>			NAVAJO			256
KENWOOD 146 NOBLE 98 STIGLER 197 KEOTA 194 NORMAN 99 STILWELL 197 KETCHUM 118 NORWOOD 78 STRATFORD 170 KEYES 93 OAKS-MISSION 149 STRINGTOWN 21 KEYS 76 OILTON 133 STROUD 266 KILDARE 224 OKEENE 33 SWINK 90 KILDARE 224 OKEENE 33 SWINK 90 KINGFISHER 232 OLLYE 134 TAHLEQUAH 81 KINTA 195 OLUSTEE 210 TALHINA 257 KREMLIN-HILLSDALE 162 PAANGA 252 TALOGA 151 LAVERNE 193 PAOLI 168 TENKILLER 82 LAWTON 112 PAULS VALLEY 169 TERRAL 213 LEFLORE 250 PECHAM 26 THMBERLAKE 15						
KEOTA 194 NORMAN 99 STILWELL 9 KETCHUM 118 NORWOOD 78 STRATFORD 170 KEYS 76 OILTON 133 STROUD 266 KEYS 76 OILTON 133 STROUD 266 KIEFER 128 OKARCHE 234 STUART 203 KILDARE 224 OKEENE 33 SWINK 90 KINGFISHER 232 OLUVE 134 TAHLEQUAH 81 KINTA 195 OLUSTEE 210 TALHINA 81 LANE 20 PANAMA 252 TALOGA 151 LAVERNE 193 PAOLI 168 TERRAL 213 LAVERNE 193 PAOLI 168 TERRAL 213 LAYERNE 193 PAOLI 168 TERRAL 213 LAYERNE 194 PELS YALLEY 169 TERRAL 213 LAYEUNO						
KETCHUM 118 NORWOOD 78 STRATFORD 170 KEYES 93 OAKS-MISSION 149 STRINGTOWN 21 KEYS 76 OILTON 133 STROUD 266 KIEFER 128 OKARCHE 234 STUART 203 KILDARE 224 OKEENE 33 SWINK 90 KINGFISHER 232 OLIVE 134 TAHLEQUAH 81 KINTA 195 OLUSTEE 210 TALIHINA 257 KREMILN-HILLSDALE 162 PANADA 252 TALOGA 151 LANE 20 PANOLA 240 TEMPLE 115 LAVERNE 193 PAOLI 168 TEMPLE 115 LAVERNE 193 PAOLI 168 TEMPLE 121 LEACH 147 PEAUIS VALLEY 169 TERRAL 213 LEFLORE 250 PECKHAM 226 TIMBERLAKE 15		146				
KEYES 93 OAKS-MISSION 149 STRINGTOWN 21 KEYS 76 OILTON 133 STROUD 266 KIEFER 128 OKARCHE 234 STUART 203 KILDARE 224 OKEENE 33 SWINK 90 KILDARE 224 OKEENE 134 TAHLEQUAH 81 KINTA 195 OLUSTEE 210 TALIMA 257 KREMILIN-HILLSDALE 162 PANAMA 252 TALOGA 151 LANE 20 PANOLA 240 TEMPLE 115 LAVERNE 193 PAOLI 168 TENKILLER 82 LAWTON 112 PAULS VALLEY 169 TERRAL 213 LEACHOR 147 PEAVINE 6 THOMAS-FAY-CUSTER 139 LEYLORE 250 PECKHAM 226 TIMBERLAKE 15 LEXINGTON 95 PEGGS 79 TISHOMINS-FAY-CUSTER 139						
KEYS 76 OILTON 133 STROUD 266 KIEFER 128 OKARCHE 234 STUART 203 KILDARE 224 OKEENE 33 SWINK 90 KINTA 195 OLUSTEE 134 TAHLEQUAH 81 KINTA 195 OLUSTEE 210 TALHINA 257 KREMILIN-HILLSDALE 162 PANAMA 252 TALOGA 151 LANE 20 PANOLA 240 TEMPLE 115 LAVERNE 193 PAOLI 168 TENKILLER 82 LAPTONI 101 169 TEMPLE 132 162 162 162	KETCHUM		NORWOOD	78	STRATFORD	
KIEFER 128 OKARCHE 234 STUART 203 KILDARE 224 OKEENE 33 SWINK 90 KINOFISHER 232 OLIVE 134 TAHLEQUAH 81 KINTA 195 OLUSTEE 210 TALHINA 257 KREMLIN-HILLSDALE 162 PANAMA 252 TALOGA 151 LAVERNE 20 PANOLA 240 TEMPLE 115 LAVERNE 193 PAOLI 168 TENKILLER 82 LAWTON 112 PAULS VALLEY 169 TERRAL 213 LEACH 147 PEAVINE 6 THOMAS-FAY-CUSTER 139 LEACH 147 PEAVINE 6 THOMAS-FAY-CUSTER 139 LEACH 147 PEAVINE 6 THOMAS-FAY-CUSTER 139 LEACH 147 PECKHAM 226 TIMBERLAKE 15 LEXINGTON 95 PEGGS 79 TISHOMINGO 228	KEYES	93	OAKS-MISSION	149	STRINGTOWN	21
KILDARE 224 OKEENE 33 SWINK 90 KINGFISHER 232 OLIVE 134 TAHLEQUAH 81 KINTA 195 OLUSTEE 210 TALHINA 257 KREMLIN-HILLSDALE 162 PANAMA 252 TALOGA 151 LANE 20 PANOLA 240 TEMPLE 115 LAVERNE 193 PAOLI 168 TENKILLER 82 LAWTON 112 PAULS VALLEY 169 TERRAL 213 LEACH 147 PECKHAM 226 TIMBERLAKE 15 LEXINGTON 95 PEGGS 79 TISHOMINGO 220 LINDSAY 166 PIEDMONT 60 TONKAWA 228 LITLE AXE 96 PIONEER 181 TUPELO 103 LOMEGA 233 PIONEER 181 TURPIN 26 LONE GROVE 68 PLAINVIEW 69 TUSHKA 22 <	KEYS		OILTON		STROUD	
KINGFISHER 232 OLIVE 134 TAHLEQUAH 81 KINTA 195 OLUSTEE 210 TALIHINA 257 KREMLIN-HILLSDALE 162 PANAMA 252 TALOGA 151 LANE 20 PANOLA 240 TEMPLE 115 LAVERNE 193 PAOLI 168 TENKILLER 82 LAVERNE 193 PAOLI 168 TENKILLER 82 LAVERNE 194 TERRAL 213 LEACH 147 PEAVINE 6 THOMAS-FAY-CUSTER 139 LEACH 147 PEAVINE 6 THOMAS-FAY-CUSTER 139 LEACH 129 139 LEACH 139 LEACH 130 L	KIEFER	128	OKARCHE		STUART	203
KINTA	KILDARE	224	OKEENE	33	SWINK	90
KREMLIN-HILLSDALE 162 PANAMA 252 TALOGA 151 LANE 20 PANOLA 240 TEMPLE 115 LAVERNE 193 PAOLI 168 TENKILLER 82 LAWTON 112 PAULS VALLEY 169 TERRAL 213 LEACH 147 PEAVINE 6 THOMAS-FAY-CUSTER 139 LeFLORE 250 PECKHAM 226 TIMBERLAKE 15 LEXINGTON 95 PEGGS 79 TISHOMINGO 220 LINDSAY 166 PIEDMONT 60 TONKAWA 228 LOMEGA 233 PIONEER 181 TUPELO 103 LOME GROVE 68 PLAINVIEW 69 TUSHKA 22 LONE STAR 129 PLAINVIEW 94 TUTTILE 183 LOW ES ASICKLES 53 PONCA CITY 227 VERDEN 184 LOW ES ASICKLES 53 PONCA CITY 227 VERDEN	KINGFISHER	232	OLIVE	134	TAHLEQUAH	81
LANE 20 PANOLA 240 TEMPLE 115 LAVERNE 193 PAOLI 168 TENKILLER 82 LAWTON 112 PAULS VALLEY 169 TERRAL 213 LEACH 147 PEAVINE 6 THOMAS-FAY-CUSTER 139 LEFLORE 250 PECKHAM 226 TIMBERLAKE 15 LEXINGTON 95 PEGGS 79 TISHOMINGO 220 LINDSAY 166 PIEDMONT 60 TONKAWA 228 LITTLE AXE 96 PIONEER 181 TUPELO 103 LOMEGA 233 PIONEER-PLEASANT VALE 163 TURPIN 26 LONE GROVE 68 PLAINVIEW 69 TUSHKA 22 LONE STAR 129 PLAINVIEW 94 TUTTLE 183 LONE STAR 129 PLAINVIEW 94 TUTTLE 183 LONE STAR 129 POCOLA 253 UNION CITY	KINTA	195	OLUSTEE	210	TALIHINA	257
LAVERNE 193 PAOLI 168 TENKILLER 82 LAWTON 112 PAULS VALLEY 169 TERRAL 213 LEACH 147 PEAVINE 6 THOMAS-FAY-CUSTER 139 LEFLORE 250 PECKHAM 226 TIMBERLAKE 15 LEXINGTON 95 PEGGS 79 TISHOMINGO 220 LINDSAY 166 PIEDMONT 60 TONKAWA 228 LITTLE AXE 96 PIONEER 181 TUPPIN 26 LOMEGA 233 PIONEER-PLEASANT VALE 163 TURPIN 26 LONE GROVE 68 PLAINVIEW 69 TUSHKA 22 LONE STAR 129 PLAINVIEW 49 TUTTLE 183 LONE STAR 129 PLAINVIEW 49 TUTTLE 183 LONE STAR 129 PLAINVIEW 49 TUTTLE 183 LONE STAR 129 PLAINVIEW 49 TUTTLE	KREMLIN-HILLSDALE	162	PANAMA	252	TALOGA	151
LAWTON 112 PAULS VALLEY 169 TERRAL 213 LEACH 147 PEAVINE 6 THOMAS-FAY-CUSTER 139 LeFLORE 250 PECKHAM 226 TIMBERLAKE 15 LEXINGTON 95 PEGGS 79 TISHOMINGO 220 LINDSAY 166 PIEDMONT 60 TONKAWA 228 LITTLE AXE 96 PIONEER 181 TUPELO 103 LOMEGA 233 PIONEER-PLEASANT VALE 163 TURPIN 26 LONE GROVE 68 PLAINVIEW 69 TUSHKA 22 LONE STAR 129 PLAINVIEW 94 TUTTLE 183 LONE BASICKLES 53 PONCA CITY 227 VERDEN 184 LOWREY 77 POND CREEK-HUNTER 187 VICI 152 MANUM 190 POTEAU 254 VINITA 119 MANINGRO 130 PRAGUE 255 WALTERS <td>LANE</td> <td>20</td> <td>PANOLA</td> <td>240</td> <td>TEMPLE</td> <td>115</td>	LANE	20	PANOLA	240	TEMPLE	115
LEACH 147 PEAVINE 6 THOMAS-FAY-CUSTER 139 LeFLORE 250 PECKHAM 226 TIMBERLAKE 15 LEXINGTON 95 PEGGS 79 TISHOMINGO 220 LINDSAY 166 PIEDMONT 60 TONKAWA 228 LITTLE AXE 96 PIEDMONT 163 TURPIN 26 LOMEGA 233 PIONEER PLEASANT VALE 163 TURPIN 26 LONE GROVE 68 PLAINVIEW 69 TUSHKA 22 LONE STAR 129 PLAINVIEW 94 TUTTLE 183 LONE STAR 129 PLAINVIEW 94 TUTTLE 183 LOWERY 77 PONCA CITY 227 VERDEN 184 LOWKEY 77 POND CREEK-HUNTER 187 VICI 152 MANGUM 190 POTEAU 254 VINITA 119 MANNFORD 130 PRAGUE 265 WAKITA	LAVERNE	193	PAOLI	168	TENKILLER	82
LeFLORE 250 PECKHAM 226 TIMBERLAKE 15 LEXINGTON 95 PEGGS 79 TISHOMINGO 220 LINDSAY 166 PIEDMONT 60 TONKAWA 228 LITTLE AXE 96 PIONEER 181 TUPELO 103 LOMEGA 233 PIONEER-PLEASANT VALE 163 TURPIN 26 LONE GROVE 68 PLAINVIEW 69 TUSHKA 22 LONE STAR 129 PLAINVIEW 94 TUTITLE 183 LOWE WOLF 236 POCOLA 253 UNION CITY 62 LOWKEY 77 PONDA CREEK-HUNTER 187 VICI 152 MANGUM 190 POTEAU 254 VINITA	LAWTON	112	PAULS VALLEY	169	TERRAL	213
LEXINGTON 95 PEGGS 79 TISHOMINGO 220 LINDSAY 166 PIEDMONT 60 TONKAWA 228 LITTLE AXE 96 PIONEER 181 TUPELO 103 LOMEGA 233 PIONEER-PLEASANT VALE 163 TURPIN 26 LONE GROVE 68 PLAINVIEW 69 TUSHKA 22 LONE STAR 129 PLAINVIEW 94 TUTTLE 183 LONE BASICKLES 53 POCOLA 253 UNION CITY 62 LOOKEBA SICKLES 53 PONCA CITY 227 VERDEN 184 LOWREY 77 POND CREEK-HUNTER 187 VICI 152 MANGUM 190 POTEAU 254 VINITA 119 MANFORD 130 PRAGUE 265 WAKITA 188 MANNSVILLE 216 PRETTY WATER 135 WALTERS 110 MAYSVILLE 167 RINGLING 211 WATO	LEACH	147	PEAVINE	6	THOMAS-FAY-CUSTER	139
LINDSAY 166 PIEDMONT 60 TONKAWA 228 LITTLE AXE 96 PIONEER 181 TUPELO 103 LOMEGA 233 PIONEER-PLEASANT VALE 163 TURPIN 26 LONE GROVE 68 PLAINVIEW 69 TUSHKA 22 LONE STAR 129 PLAINVIEW 94 TUTTLE 183 LONE WOLF 236 POCOLA 253 UNION CITY 62 LOOKEBA SICKLES 53 PONCA CITY 227 VERDEN 184 LOWREY 77 POND CREEK-HUNTER 187 VICI 152 MANGUM 190 POTEAU 254 VINITA 119 MANNFORD 130 PRAGUE 265 WAKITA 188 MANNSVILLE 216 PRETTY WATER 135 WALTERS 116 MAPLE 58 RAVIA 219 WAPANUCKA 221 MAYSVILLE 167 RINGLING 211 WATTS	LeFLORE	250	PECKHAM	226	TIMBERLAKE	15
LITTLE AXE 96 PIONEER 181 TUPELO 103 LOMEGA 233 PIONEER-PLEASANT VALE 163 TURPIN 26 LONE GROVE 68 PLAINVIEW 69 TUSHKA 22 LONE STAR 129 PLAINVIEW 94 TUTTLE 183 LONE WOLF 236 POCOLA 253 UNION CITY 62 LOOKEBA SICKLES 53 PONCA CITY 227 VERDEN 184 LOWREY 77 POND CREEK-HUNTER 187 VICI 152 MANGUM 190 POTEAU 254 VINITA 119 MANNFORD 130 PRAGUE 265 WAKITA 118 MANNFORD 130 PRETTY WATER 135 WALTERS 116 MAPLE 58 RAVIA 219 WAPANUCKA 221 MAYSVILLE 167 RINGLING 211 WATTIS 10 McCURTAIN 196 RIVERSIDE 61 WAUKOMIS <td>LEXINGTON</td> <td>95</td> <td>PEGGS</td> <td>79</td> <td>TISHOMINGO</td> <td>220</td>	LEXINGTON	95	PEGGS	79	TISHOMINGO	220
LOMEGA 233 PIONEER-PLEASANT VALE 163 TURPIN 26 LONE GROVE 68 PLAINVIEW 69 TUSHKA 22 LONE STAR 129 PLAINVIEW 94 TUTTLE 183 LONE WOLF 236 POCOLA 253 UNION CITY 62 LOOKEBA SICKLES 53 PONCA CITY 227 VERDEN 184 LOWREY 77 POND CREEK-HUNTER 187 VICI 152 MANGUM 190 POTEAU 254 VINITA 119 MANNFORD 130 PRAGUE 265 WAKITA 188 MANNSVILLE 216 PRETTY WATER 135 WALTERS 116 MAPLE 58 RAVIA 219 WAPANUCKA 221 MAYSVILLE 167 RINGLING 211 WATTS 10 McCURTAIN 196 RIVERSIDE 61 WAUKOMIS 164 MEDFORD 186 ROBIN HILL 100 WAUTIKA<	LINDSAY	166	PIEDMONT	60	TONKAWA	228
LONE GROVE 68 PLAINVIEW 69 TUSHKA 22 LONE STAR 129 PLAINVIEW 94 TUTTLE 183 LONE WOLF 236 POCOLA 253 UNION CITY 62 LOOKEBA SICKLES 53 PONCA CITY 227 VERDEN 184 LOWREY 77 POND CREEK-HUNTER 187 VICI 152 MANGUM 190 POTEAU 254 VINITA 119 MANNFORD 130 PRAGUE 265 WAKITA 188 MANNSVILLE 216 PRETTY WATER 135 WALTERS 116 MAPLE 58 RAVIA 219 WAPANUCKA 221 MARYETTA 5 RED OAK 241 WATONGA 34 MAYSVILLE 167 RINGLING 211 WATTS 10 McCURTAIN 196 RIVERSIDE 61 WAUKOMIS 164 MEDFORD 186 ROBIN HILL 100 WAUKIKA	LITTLE AXE	96	PIONEER	181	TUPELO	103
LONE STAR 129 PLAINVIEW 94 TUTTLE 183 LONE WOLF 236 POCOLA 253 UNION CITY 62 LOOKEBA SICKLES 53 PONCA CITY 227 VERDEN 184 LOWREY 77 POND CREEK-HUNTER 187 VICI 152 MANGUM 190 POTEAU 254 VINITA 119 MANNFORD 130 PRAGUE 265 WAKITA 188 MANNSVILLE 216 PRETTY WATER 135 WALTERS 116 MAPLE 58 RAVIA 219 WAPANUCKA 221 MARYETTA 5 RED OAK 241 WATONGA 34 MAYSVILLE 167 RINGLING 211 WATTS 10 McCURTAIN 196 RIVERSIDE 61 WAUKOMIS 164 MEEKER 264 ROCK CREEK 41 WEATHERFORD 140 MERRITT 29 ROCKY MOUNTAIN 7 WELCH	LOMEGA	233	PIONEER-PLEASANT VALE	163	TURPIN	26
LONE WOLF 236 POCOLA 253 UNION CITY 62 LOOKEBA SICKLES 53 PONCA CITY 227 VERDEN 184 LOWREY 77 POND CREEK-HUNTER 187 VICI 152 MANGUM 190 POTEAU 254 VINITA 119 MANNFORD 130 PRAGUE 265 WAKITA 188 MANNSVILLE 216 PRETTY WATER 135 WALTERS 116 MAPLE 58 RAVIA 219 WAPANUCKA 221 MARYSVILLE 167 RINGLING 211 WATONGA 34 MAYSVILLE 167 RINGLING 211 WATTS 10 McCURTAIN 196 RIVERSIDE 61 WAUKOMIS 164 MEDFORD 186 ROBIN HILL 100 WAURIKA 214 MEEKER 264 ROCK CREEK 41 WEATHERFORD 140 MERRITT 29 ROCKY MOUNTAIN 7 WELCH	LONE GROVE	68	PLAINVIEW	69	TUSHKA	22
LOOKEBA SICKLES 53 PONCA CITY 227 VERDEN 184 LOWREY 77 POND CREEK-HUNTER 187 VICI 152 MANGUM 190 POTEAU 254 VINITA 119 MANNFORD 130 PRAGUE 265 WAKITA 188 MANNSVILLE 216 PRETTY WATER 135 WALTERS 116 MAPLE 58 RAVIA 219 WAPANUCKA 221 MARYETTA 5 RED OAK 241 WATONGA 34 MAYSVILLE 167 RINGLING 211 WATTS 10 McCURTAIN 196 RIVERSIDE 61 WAUKOMIS 164 MEDFORD 186 ROBIN HILL 100 WAURIKA 214 MEEKER 264 ROCK CREEK 41 WEATHERFORD 140 MERRITT 29 ROCKY MOUNTAIN 7 WELCH 120 MIDDLEBERG 178 RUSH SPRINGS 182 WELLSTON <td>LONE STAR</td> <td>129</td> <td>PLAINVIEW</td> <td>94</td> <td>TUTTLE</td> <td>183</td>	LONE STAR	129	PLAINVIEW	94	TUTTLE	183
LOWREY 77 POND CREEK-HUNTER 187 VICI 152 MANGUM 190 POTEAU 254 VINITA 119 MANNFORD 130 PRAGUE 265 WAKITA 188 MANNSVILLE 216 PRETTY WATER 135 WALTERS 116 MAPLE 58 RAVIA 219 WAPANUCKA 221 MARYETTA 5 RED OAK 241 WATONGA 34 MAYSVILLE 167 RINGLING 211 WATTS 10 McCURTAIN 196 RIVERSIDE 61 WAUKOMIS 164 MEDFORD 186 ROBIN HILL 100 WAURIKA 214 MEEKER 264 ROCK CREEK 41 WEATHERFORD 140 MERRITT 29 ROCKY MOUNTAIN 7 WELCH 120 MIDDLEBERG 178 RUSH SPRINGS 182 WELLSTON 267 MILLBURN 217 RYAN 212 WESTVILLE	LONE WOLF	236	POCOLA	253	UNION CITY	62
MANGUM 190 POTEAU 254 VINITA 119 MANNFORD 130 PRAGUE 265 WAKITA 188 MANNSVILLE 216 PRETTY WATER 135 WALTERS 116 MAPLE 58 RAVIA 219 WAPANUCKA 221 MARYETTA 5 RED OAK 241 WATONGA 34 MAYSVILLE 167 RINGLING 211 WATTS 10 McCURTAIN 196 RIVERSIDE 61 WAUKOMIS 164 MEDFORD 186 ROBIN HILL 100 WAURIKA 214 MEEKER 264 ROCK CREEK 41 WEATHERFORD 140 MERRITT 29 ROCKY MOUNTAIN 7 WELCH 120 MIDDLEBERG 178 RUSH SPRINGS 182 WELSTON 267 MILBURN 217 RYAN 212 WESTVILLE 11 MILCREK 218 SAPULPA 136 WETUMKA 204	LOOKEBA SICKLES	53	PONCA CITY	227	VERDEN	184
MANNFORD 130 PRAGUE 265 WAKITA 188 MANNSVILLE 216 PRETTY WATER 135 WALTERS 116 MAPLE 58 RAVIA 219 WAPANUCKA 221 MARYETTA 5 RED OAK 241 WATONGA 34 MAYSVILLE 167 RINGLING 211 WATTS 10 McCURTAIN 196 RIVERSIDE 61 WAUKOMIS 164 MEDFORD 186 ROBIN HILL 100 WAURIKA 214 MEEKER 264 ROCK CREEK 41 WEATHERFORD 140 MERRITT 29 ROCKY MOUNTAIN 7 WELCH 120 MIDDLEBERG 178 RUSH SPRINGS 182 WELLSTON 267 MILBURN 217 RYAN 212 WESTVILLE 11 MILFAY 131 SAPULPA 136 WETUMKA 204 MILL CREEK 218 SAYRE 30 WHITE ROCK <	LOWREY	77	POND CREEK-HUNTER	187	VICI	152
MANNSVILLE 216 PRETTY WATER 135 WALTERS 116 MAPLE 58 RAVIA 219 WAPANUCKA 221 MARYETTA 5 RED OAK 241 WATONGA 34 MAYSVILLE 167 RINGLING 211 WATTS 10 McCURTAIN 196 RIVERSIDE 61 WAUKOMIS 164 MEDFORD 186 ROBIN HILL 100 WAURIKA 214 MEEKER 264 ROCK CREEK 41 WEATHERFORD 140 MERRITT 29 ROCKY MOUNTAIN 7 WELCH 120 MIDDLEBERG 178 RUSH SPRINGS 182 WELLSTON 267 MILBURN 217 RYAN 212 WESTVILLE 11 MILFAY 131 SAPULPA 136 WETUMKA 204 MILL CREEK 218 SAYRE 30 WHITE OAK 121 MINCO 179 SEILING 150 WHITE BAD <	MANGUM	190	POTEAU	254	VINITA	119
MAPLE 58 RAVIA 219 WAPANUCKA 221 MARYETTA 5 RED OAK 241 WATONGA 34 MAYSVILLE 167 RINGLING 211 WATTS 10 McCURTAIN 196 RIVERSIDE 61 WAUKOMIS 164 MEDFORD 186 ROBIN HILL 100 WAURIKA 214 MEEKER 264 ROCK CREEK 41 WEATHERFORD 140 MERRITT 29 ROCKY MOUNTAIN 7 WELCH 120 MIDDLEBERG 178 RUSH SPRINGS 182 WELLSTON 267 MILBURN 217 RYAN 212 WESTVILLE 11 MILFAY 131 SAPULPA 136 WETUMKA 204 MILL CREEK 218 SAYRE 30 WHITE OAK 121 MINCO 179 SEILING 150 WHITE ROCK 268 MONROE 251 SHADY GROVE 80 WHITESBORO <td< td=""><td>MANNFORD</td><td>130</td><td>PRAGUE</td><td>265</td><td>WAKITA</td><td>188</td></td<>	MANNFORD	130	PRAGUE	265	WAKITA	188
MARYETTA 5 RED OAK 241 WATONGA 34 MAYSVILLE 167 RINGLING 211 WATTS 10 McCURTAIN 196 RIVERSIDE 61 WAUKOMIS 164 MEDFORD 186 ROBIN HILL 100 WAURIKA 214 MEEKER 264 ROCK CREEK 41 WEATHERFORD 140 MERRITT 29 ROCKY MOUNTAIN 7 WELCH 120 MIDDLEBERG 178 RUSH SPRINGS 182 WELLSTON 267 MILBURN 217 RYAN 212 WESTVILLE 11 MILFAY 131 SAPULPA 136 WETUMKA 204 MILL CREEK 218 SAYRE 30 WHITE OAK 121 MINCO 179 SEILING 150 WHITEBEAD 171 MOORE 97 SHADY POINT 255 WHITESBORO 258 MOSELEY 148 SHATTUCK 156 WHITESBORO	MANNSVILLE	216	PRETTY WATER	135	WALTERS	116
MAYSVILLE 167 RINGLING 211 WATTS 10 McCURTAIN 196 RIVERSIDE 61 WAUKOMIS 164 MEDFORD 186 ROBIN HILL 100 WAURIKA 214 MEEKER 264 ROCK CREEK 41 WEATHERFORD 140 MERRITT 29 ROCKY MOUNTAIN 7 WELCH 120 MIDDLEBERG 178 RUSH SPRINGS 182 WELLSTON 267 MILBURN 217 RYAN 212 WESTVILLE 11 MILFAY 131 SAPULPA 136 WETUMKA 204 MILL CREEK 218 SAYRE 30 WHITE OAK 121 MINCO 179 SEILING 150 WHITE ROCK 268 MONROE 251 SHADY GROVE 80 WHITEBEAD 171 MOSELEY 148 SHATTUCK 156 WHITESBORO 258	MAPLE	58	RAVIA	219	WAPANUCKA	221
McCURTAIN 196 RIVERSIDE 61 WAUKOMIS 164 MEDFORD 186 ROBIN HILL 100 WAURIKA 214 MEEKER 264 ROCK CREEK 41 WEATHERFORD 140 MERRITT 29 ROCKY MOUNTAIN 7 WELCH 120 MIDDLEBERG 178 RUSH SPRINGS 182 WELLSTON 267 MILBURN 217 RYAN 212 WESTVILLE 11 MILFAY 131 SAPULPA 136 WETUMKA 204 MILC CREEK 218 SAYRE 30 WHITE OAK 121 MINCO 179 SEILING 150 WHITE ROCK 268 MONROE 251 SHADY GROVE 80 WHITEBEAD 171 MOORE 97 SHADY POINT 255 WHITESBORO 258 MOSELEY 148 SHATTUCK 156 WHITESBORO 258	MARYETTA	5	RED OAK	241	WATONGA	34
MEDFORD 186 ROBIN HILL 100 WAURIKA 214 MEEKER 264 ROCK CREEK 41 WEATHERFORD 140 MERRITT 29 ROCKY MOUNTAIN 7 WELCH 120 MIDDLEBERG 178 RUSH SPRINGS 182 WELLSTON 267 MILBURN 217 RYAN 212 WESTVILLE 11 MILFAY 131 SAPULPA 136 WETUMKA 204 MILC CREEK 218 SAYRE 30 WHITE OAK 121 MINCO 179 SEILING 150 WHITE ROCK 268 MONROE 251 SHADY GROVE 80 WHITEBEAD 171 MOORE 97 SHADY POINT 255 WHITEFIELD 198 MOSELEY 148 SHATTUCK 156 WHITESBORO 258	MAYSVILLE	167	RINGLING	211	WATTS	10
MEEKER 264 ROCK CREEK 41 WEATHERFORD 140 MERRITT 29 ROCKY MOUNTAIN 7 WELCH 120 MIDDLEBERG 178 RUSH SPRINGS 182 WELLSTON 267 MILBURN 217 RYAN 212 WESTVILLE 11 MILFAY 131 SAPULPA 136 WETUMKA 204 MILL CREEK 218 SAYRE 30 WHITE OAK 121 MINCO 179 SEILING 150 WHITE ROCK 268 MONROE 251 SHADY GROVE 80 WHITEBEAD 171 MOORE 97 SHADY POINT 255 WHITEFIELD 198 MOSELEY 148 SHATTUCK 156 WHITESBORO 258	McCURTAIN	196	RIVERSIDE	61	WAUKOMIS	164
MERRITT 29 ROCKY MOUNTAIN 7 WELCH 120 MIDDLEBERG 178 RUSH SPRINGS 182 WELLSTON 267 MILBURN 217 RYAN 212 WESTVILLE 11 MILFAY 131 SAPULPA 136 WETUMKA 204 MILL CREEK 218 SAYRE 30 WHITE OAK 121 MINCO 179 SEILING 150 WHITE ROCK 268 MONROE 251 SHADY GROVE 80 WHITEBEAD 171 MOORE 97 SHADY POINT 255 WHITEFIELD 198 MOSELEY 148 SHATTUCK 156 WHITESBORO 258	MEDFORD	186	ROBIN HILL	100	WAURIKA	214
MIDDLEBERG 178 RUSH SPRINGS 182 WELLSTON 267 MILBURN 217 RYAN 212 WESTVILLE 11 MILFAY 131 SAPULPA 136 WETUMKA 204 MILL CREEK 218 SAYRE 30 WHITE OAK 121 MINCO 179 SEILING 150 WHITE ROCK 268 MONROE 251 SHADY GROVE 80 WHITEBEAD 171 MOORE 97 SHADY POINT 255 WHITEFIELD 198 MOSELEY 148 SHATTUCK 156 WHITESBORO 258	MEEKER	264	ROCK CREEK	41	WEATHERFORD	140
MILBURN 217 RYAN 212 WESTVILLE 11 MILFAY 131 SAPULPA 136 WETUMKA 204 MILL CREEK 218 SAYRE 30 WHITE OAK 121 MINCO 179 SEILING 150 WHITE ROCK 268 MONROE 251 SHADY GROVE 80 WHITEBEAD 171 MOORE 97 SHADY POINT 255 WHITEFIELD 198 MOSELEY 148 SHATTUCK 156 WHITESBORO 258	MERRITT	29	ROCKY MOUNTAIN	7	WELCH	120
MILFAY 131 SAPULPA 136 WETUMKA 204 MILL CREEK 218 SAYRE 30 WHITE OAK 121 MINCO 179 SEILING 150 WHITE ROCK 268 MONROE 251 SHADY GROVE 80 WHITEBEAD 171 MOORE 97 SHADY POINT 255 WHITEFIELD 198 MOSELEY 148 SHATTUCK 156 WHITESBORO 258	MIDDLEBERG	178	RUSH SPRINGS	182	WELLSTON	267
MILL CREEK 218 SAYRE 30 WHITE OAK 121 MINCO 179 SEILING 150 WHITE ROCK 268 MONROE 251 SHADY GROVE 80 WHITEBEAD 171 MOORE 97 SHADY POINT 255 WHITEFIELD 198 MOSELEY 148 SHATTUCK 156 WHITESBORO 258	MILBURN	217	RYAN	212	WESTVILLE	11
MINCO179SEILING150WHITE ROCK268MONROE251SHADY GROVE80WHITEBEAD171MOORE97SHADY POINT255WHITEFIELD198MOSELEY148SHATTUCK156WHITESBORO258	MILFAY	131	SAPULPA	136	WETUMKA	204
MONROE251SHADY GROVE80WHITEBEAD171MOORE97SHADY POINT255WHITEFIELD198MOSELEY148SHATTUCK156WHITESBORO258	MILL CREEK	218	SAYRE	30	WHITE OAK	121
MOORE97SHADY POINT255WHITEFIELD198MOSELEY148SHATTUCK156WHITESBORO258	MINCO	179	SEILING	150	WHITE ROCK	268
MOSELEY 148 SHATTUCK 156 WHITESBORO 258	MONROE	251	SHADY GROVE	80	WHITEBEAD	171
	MOORE	97	SHADY POINT	255	WHITEFIELD	198
MOSS 202 SILO 42 WILBURTON 242	MOSELEY	148	SHATTUCK	156	WHITESBORO	258
	MOSS	202	SILO	42	WILBURTON	242

District	Page	District	Page	District	Page
WILSON	71	WYNNEWOOD	172	ZION	12
WISTER	259	YUKON	63		
WOODALL	83	ZANEIS	72		

ALPHABETICAL LISTING OF SCHOOL DISTRICTS IN VOLUME 2 of 2

District	Page	District	Page	District	Page
ADA	412	CENTRAL HIGH	479	FOYIL	449
ADAIR	283	CHECOTAH	312	FREDERICK	496
AFTON	381	CHELSEA	447	FREEDOM	527
ALBION	434	CHEYENNE	441	FRINK-CHAMBERS	400
ALINE-CLEO	277	CHOCTAW/NICOMA PARK	346	FRONTIER	332
ALLEN	413	CHOUTEAU-MAZIE	284	GANS	469
ALVA	526	CIMARRON	278	GLENCOE	392
ANDERSON	369	CLAREMORE	448	GLENPOOL	503
ANTLERS	435	CLAYTON	436	GLOVER	303
ASHER	420	CLEVELAND	388	GOODWELL	486
AVANT	370	COLLINSVILLE	502	GORE	470
BARNSDALL	371	COMANCHE	480	GRAHAM	340
BARTLESVILLE	517	COMMERCE	382	GRANDFIELD	497
BATTIEST	298	COPAN	519	GRANDVIEW	483
BEARDEN	338	CORDELL	523	GREENVILLE	273
BEGGS	360	COWETA	513	GROVE	424
BELFONTE	466	COYLE	269	GUTHRIE	271
BERRYHILL	499	CRESCENT	270	GUYMON	487
BETHANY	345	CROOKED OAK	347	HAILEYVILLE	401
BETHEL	421	CROWDER	399	HAMMON	442
BILLINGS	331	CRUTCHO	348	HANNA	314
BIXBY	500	CUSHING	391	HARDESTY	488
BLANCHARD	291	DALE	422	HARRAH	351
BOLEY	339	DAVIDSON	495	HARTSHORNE	402
BOWLEGS	455	DAVIS	318	HASKELL	323
BOWRING	372	DEER CREEK	349	HAWORTH	304
BOYNTON-MOTON	320	DENISON	300	HAYWOOD	403
BRAGGS	321	DEWAR	361	HENRYETTA	362
BRAY-DOYLE	478	DEWEY	520	HILLDALE	324
BROKEN ARROW	501	DIBBLE	293	HOLLY CREEK	305
BROKEN BOW	299	DUNCAN	481	HOMINY	373
BRUSHY	467	EAGLETOWN	301	HOOKER	489
BURNS FLAT-DILL CITY	521	EARLSBORO	423	IDABEL	306
BUTNER	456	EDMOND	350	INDIANOLA	404
BYARS	292	EMPIRE	482	INOLA	450
BYNG	414	EUFAULA	313	JENKS	504
CANADIAN	398	FAIRLAND	383	JENNINGS	389
CANEY VALLEY	518	FAIRVIEW	279	JONES	352
CANUTE	522	FOREST GROVE	302	JUSTICE	457
CATOOSA	446	FORT GIBSON	322	JUSTUS-TIAWAH	451
CENTRAL	468	FORT SUPPLY	529	KEYSTONE	505

District	Page	District	Page	District	Page
KINGSTON	281	OPTIMA	490	STIDHAM	317
KIOWA	405	OSAGE	286	STILLWATER	396
KONAWA	458	OSAGE HILLS	375	STONEWALL	418
KREBS	406	OWASSO	507	STRAIGHT	491
LATTA	415	PADEN	343	STROTHER	463
LEEDEY	443	PAWHUSKA	376	SULPHUR	319
LIBERTY	506	PAWNEE	390	SWEETWATER	445
LIBERTY	471	PERKINS-TRYON	394	TANNEHILL	411
LOCUST GROVE	285	PERRY	334	TECUMSEH	432
LUKFATA	307	PICKETT-CENTER	416	TEXHOMA	492
LUTHER	353	PITTSBURG	408	THACKERVILLE	275
MACOMB	425	PLEASANT GROVE	429	TIPTON	498
MADILL	282	PLEASANT GROVE	460	TULSA	511
MARBLE CITY	472	PORTER CONSOLIDATED	515	TURKEY FORD	386
MARIETTA	274	PORUM	327	TURNER	276
MARLOW	484	PRESTON	365	TUSKAHOMA	440
MASON	341	PRUE	377	TWIN HILLS	367
MAUD	426	PRYOR	287	TYRONE	493
McALESTER	407	PURCELL	295	UNION	512
McCORD	374	PUTNAM CITY	358	VALLIANT	309
McLOUD	427	QUAPAW	385	VANOSS	419
MIAMI	384	QUINTON	409	VARNUM	464
MIDWAY	315	RATTAN	439	VELMA-ALMA	485
MIDWEST CITY-DEL CITY	354	REYDON	444	VERDIGRIS	454
MILLWOOD	355	RINGWOOD	280	VIAN	477
MOFFETT	473	RIPLEY	395	WAGONER	516
MOORELAND	530	ROFF	417	WAINWRIGHT	328
MORRIS	363	ROLAND	475	WANETTE	433
MORRISON	333	RYAL	316	WARNER	329
MOYERS	437	SALINA	288	WASHINGTON	296
MULDROW	474	SALLISAW	476	WASHITA HEIGHTS	525
MULHALL-ORLANDO	272	SAND SPRINGS	508	WATSON	310
MUSKOGEE	325	SASAKWA	461	WAYNE	297
NASHOBA	438	SAVANNA	410	WAYNOKA	528
NEW LIMA	459	SCHULTER	366	WEBBERS FALLS	330
NEWCASTLE	294	SEMINOLE	462	WELEETKA	344
NORTH ROCK CREEK	428	SENTINEL	524	WESTERN HEIGHTS	359
NOWATA	335	SEQUOYAH	453	WEWOKA	465
OAK GROVE	393	SHARON-MUTUAL	531	WICKLIFFE	290
OAKDALE	356	SHAWNEE	430	WILSON	368
OKAY	514	SHIDLER	378	WOODLAND	379
OKEMAH	342	SKIATOOK	509	WOODWARD	532
OKLAHOMA CITY	357	SMITHVILLE	308	WRIGHT CITY	311
OKLAHOMA UNION	336	SOUTH COFFEYVILLE	337	WYANDOTTE	387
OKMULGEE	364	SOUTH ROCK CREEK	431	WYNONA	380
OKTAHA	326	SPAVINAW	289	YALE	397
OOLOGAH-TALALA	452	SPERRY	510	YARBROUGH	494


THE DISTRICT REPORT LAYOUT


The information presented in the "Profiles District Report" is divided into three major reporting categories: (1) <u>Community Characteristics</u>, (2) <u>District Educational Process</u>, and (3) <u>Student Performance</u>. Each of these categories represent a column of information on each school district's report (see diagram below).

The first column has two parts. The first offers general information that identifies the district and gives the information required to contact the Superintendent. The second part, labeled Community Characteristics provides a statistical sketch of the featured district's community. This information has been obtained primarily from the U.S. Census and has been specifically tabulated on those persons who live within the school district boundaries. Included is information about the educational attainment of adults, average household income, and other socioeconomic indicators.

The <u>District Educational Process</u> section reflects the learning environment provided by the school district. This section includes information on the credentials of teachers, the number of administrators and other staff, information on the various academic programs offered, and high school curriculum offerings. Additionally, a table in this section reports the amount of money the district spent in each of the major financial reporting categories.

The <u>Student Performance</u> section of the report contains information on test scores for the Oklahoma Core Curriculum Tests, also known as the Criterion-Referenced Tests (CRT). Additional data is included to show how graduating seniors fared in higher education, as well as the percentage of students who participated in Career-Tech programs in conjunction with their high school course work.



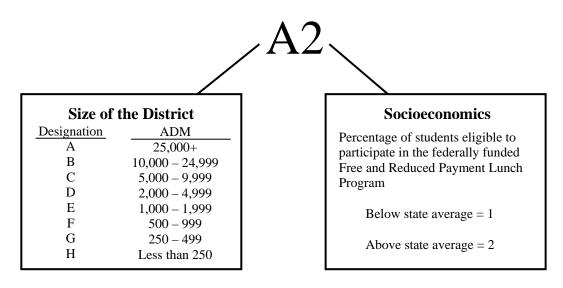


COMMUNITY GROUPING MODEL


The great diversity in Oklahoma communities, and the school districts that serve them, causes difficulty in contrasting district educational effectiveness. One way to make meaningful comparisons is to break the communities into "peer groups." In this way, the educational effectiveness of a school district serving its community can be compared to the educational effectiveness of districts serving similar communities.

Therefore, the Office of Accountability employs a "Community Grouping Model" that utilizes a district's Average Daily Membership (ADM) and the percentage of students that are eligible to participate in the federally funded Free and Reduced Payment Lunch Program. The Free and Reduced Payment Lunch Program is based on the income of the student's parents and serves as a good measure of poverty within a district. The larger percentage of students eligible for the program, the more impoverished the district community.

The model breaks the state's school districts into "district communities" which are categorized with a letter designation of A through H based upon district ADM (see listing below) and a numeric designation of 1 or 2 based upon the percentage of students eligible to participate in the Free and Reduced Payment Lunch Program. District communities with eligibility percentages above the state average (higher poverty) are given the designation of 2 while the remaining districts are given the designation of 1. This combination of letters and numbers yields 16 community group designations, A1 through H2.



The "Profiles District Report," in most cases, reports an indicator for the featured district and gives two comparative statistics, Community Group Average and State Average. The Community Group Average is the average of all the districts in a given community group (districts serving similar communities). For a listing of districts within each group, see Appendix B "Index by Community Group."



Office of Accountability – Profiles 2010 Background & Methodologies – Page xviii

EXPLANATION OF TERMS AND DATA

General Information

District Name

The name of the school district for which information is being presented.

County Name

The county in which the district resides, or the county in which the Superintendent's office resides if the district covers multiple counties.

Address & Telephone Number

Information needed to contact the Superintendent of the featured district.

Community Characteristics

A great portion of community characteristics comes from the U.S. Census statistics, which is based on persons living within each school district's boundaries. A few districts have been annexed or consolidated since the data was originally tabulated. The data for consolidated districts has been re-distributed to the districts receiving their students. For those districts that consolidated with multiple districts, the re-distribution of data was based on what percentage of the consolidating district's average daily membership (ADM) transferred to each of the receiving districts. There are two types of U.S. Census being used in this report: the 2010 Decennial Census and the 2005-2009 American Community Survey 5-Year Average (ACS 5-Year Average).

Community Group

See explanation on Page xvii.

Ethnic Makeup

Ethnic makeup of the district as determined through the district's Fall Enrollment count, based on all sites including alternative and special education centers. [State Department of Education (SDE)]

Average Property Valuation per Student

Total assessed value of property within the boundaries of the district divided by the average daily membership (ADM), or average enrollment, for 2010. These figures were supplied in December, 2010 and were current as of that date. [Oklahoma Tax Commission / SDE]

Students Eligible for Free or Reduced Lunch

The number of students eligible for participation in the federally funded Free or Reduced Payment Lunch Program divided by the district's total Fall Enrollment. [SDE]

District Population

The number of residents living within the boundaries of the district in April of 2010. [2010 Census]

Poverty Rate

Persons living below the poverty level as a percentage of all persons for whom poverty status could be determined. [2005-2009 ACS 5-Year Average]

Unemployment Rate

The ratio of unemployed persons to total persons in the civilian labor force expressed as a percentage. Civilian labor force consists of all persons age 16 and older that are employed, or wish to be employed. [2005-2009 ACS 5-Year Average]

Average Household Income

The average income of the households within the district. The figures are based on wages earned by all working members of the household. [2005-2009 ACS 5-Year Average]

Single-Parent Families

The percentage of family households with children headed by a single parent expressed as a percentage of all households with own children. [2005-2009 ACS 5-Year Average]

Highest Educational Level for Adults

The percentage of the population age 25 and older having attained various levels of education. [2005-2009 ACS 5-Year Average]

1st- 3rd Graders Receiving Reading Remediation

This represents the percentage of 1st through 3rd grade students who were on reading remediation programs during the school year. The information was reported in the "Reading Sufficiency Act Report" published by the State Department of Education. Districts administered approved reading assessment instruments and reported the results to the State Department of Education by site and grade. The rate was calculated by taking the number of students on reading remediation program in 1st through 3rd grades and dividing it by 1st through 3rd grade fall enrollment. [SDE]

Average Number of Days Absent per Student

The average daily attendance divided by the average daily membership, subtracted from 1, with result being multiplied by 175 school days. [SDE]

Mobility Rate (Incoming Students)

The number of incoming students divided by the sum of total enrollment plus incoming students minus outgoing students. [O of A / SDE]

Suspensions of 10 Days or Less

Principals were surveyed about the number of suspensions at their school during the school year with a duration of 10 days or less. This indicator was expressed as a ratio of fall enrollment to incidents of suspension. Schools not responding to the Office of Accountability survey were not included in this calculation. [O of A / SDE]

Suspensions of More than 10 Days

Principals were surveyed about the number of suspensions at their school during the school year with a duration of more than 10 days. This indicator was expressed as a ratio of fall enrollment

to incidents of suspension. Schools not responding to the Office of Accountability survey were not included in this calculation. [O of A / SDE]

Volunteer Hours per Student

Principals were surveyed about the number of volunteer hours at their school during the school year. This number was then divided by fall enrollment. Schools not responding to the Office of Accountability survey were not included in this calculation. [O of A / SDE]

Parents attending at least One Parent-Teacher Conference

The principals' estimation of what percentage of the students had at least one parent or guardian attend a minimum of one parent-teacher conference. Schools not responding to the Office of Accountability survey were not included in this calculation. [O of A]

Juveniles Charged

The juvenile statistics are based on criminal offenses only. This number refers to those juveniles charged with an offense from September of 2009 to August of 2010, who reported that they attended one of the schools in the district, expressed as a ratio of fall enrollment to juvenile offenders. For the purposes of generating statewide averages, schools with no information reported were assumed to have no juveniles charged with an offense. On the District Report these districts were listed as "None Reported." Alternative and special education centers are not included in the tabulation of data. [Office of Juvenile Affairs (OJA) / SDE]

Offenses per Juvenile Charged

The juvenile statistics are based on criminal offenses only. The average number of offenses committed by each of the charged juveniles who reported that they attended one of the schools in the district. Excludes alternative and special education centers. [OJA]

The Number of Those Charged Who were Alleged Gang Members

The number of juvenile offenders whom reported that they attended one of the schools in the district and were deemed to have gang affiliation. Excludes alternative and special education centers. [OJA]

Symbol Key

A key identifying all of the symbols or abbreviations used in the report. They are:

ADM = Average Daily Membership (average enrollment)

FTE = Full-Time Equivalent

NA = Not Applicable

** = Data protected by privacy laws

FTR = School/District Failed to Respond to Office of Accountability Survey with usable data

DNA = Data Not Available

RM = Revised Methodology

District Educational Process [State Department of Education (2009-10) except where noted]

All of the statistics in this section are based on the 1,778 schools included in the "Profiles 2010" report series unless otherwise noted. Alternative and special education centers are excluded because of their specialized missions.

Grade Organization, Area, and Enrollment

The grades offered by the district and the number of school sites open during the school year. The area of the district in square miles and student density expressed in students per square mile is also displayed in this section.

2008/2009 Average Daily Membership (ADM)

The average number of students on the school roster throughout the 2008-2009 school year. Also referred to as average enrollment. ADM includes all sites.

2009/2010 Average Daily Membership (ADM)

The average number of students on the school roster throughout the 2009-2010 school year. Also referred to as average enrollment. ADM includes all sites.

Change in ADM from 2008/2009 to 2009/2010

The numeric and percentage change in average daily membership between the 2008-09 school year and the 2009-10 school year.

Students Identified as Gifted and Talented

The number of students identified as Gifted and Talented divided by the district's total Fall Enrollment.

Students in Special Education

The number of students in Special Education Programs divided by the district's total Fall Enrollment.

Non-Special Ed. Teachers (FTEs)

Non-Special Ed. Teachers (job code = 210 or 213 except program code = 239) are counted based upon the percentage of the day they spend in the classroom and their contract length in order to calculate their Full Time Equivalent (FTE). This count excludes the time teachers spend teaching at alternative and special education centers.

Average Salary (w/ Fringe) of Non-Special Ed. Teachers

Teacher salaries are allocated to school sites based upon the percentage of time spent at each school site (the majority of teachers in the state spend 100% of their time at one school site). Coop teachers were the only exception, as their time was only considered at the district level and was fully attributed to the district that submitted their records. The total of all salaries paid to non-special education teachers are then divided by total non-special education teacher FTEs to obtain the average salary per non-special education teacher FTE. These figures include fringe benefits, but exclude extra duty pay.

Non-Special Ed. Teachers with Advanced Degree(s)

The percentage of non-special education teachers with a college degree beyond a bachelor's degree. This calculation is weighted by teacher FTE.

Average Years of Experience for Non-Special Ed. Teachers

This average is determined by weighting the average years of experience by the FTE for each non-special education teacher.

Special Education Teachers (FTEs)

Special Education Teachers (job code = 210 or 213 AND program code = 239) are counted based upon the percentage of the day they spend in the classroom and their contract length in order to calculate their Full Time Equivalent (FTE). This count excludes the time Special Education teachers spend teaching at alternative and special education centers.

Counselors (FTEs)

Counselors (job code = 203) are counted based upon the percentage of the day they spend in the school and their contract length in order to calculate their Full Time Equivalent (FTE). This count excludes the time counselors spend at alternative and special education centers.

Other Certified Professional Staff (FTEs)

All certified personnel except teachers, counselors, and administrators. This count excludes the time these staff members spend at alternative and special education centers.

School and District Administrators (FTEs)

Administrators (job code = 100 series) perform management activities that require developing broad policies and executing those policies through direction of individuals at all levels. This also includes high-level administrative activities performed directly for policy makers. This count excludes the time administrators spend at alternative and special education centers.

Average Salary of Administrators

Total salary of administrators divided by the total number of administrator FTEs. These figures include fringe benefits, but exclude extra duty pay.

Teachers per Administrator

Teacher FTE (all teachers) divided by the Administrator FTE.

District Revenue (ALL FUNDS)

There are many different "Funds" in which a school district may deposit revenue and from which it may make expenditures. "Profiles 2010" reports revenues and expenditures using "ALL FUNDS." The three basic sources of school district revenue in the state of Oklahoma are: Local & County, State, and Federal. (See Appendix C in this report and the "Profiles 2010 State Report" for a further description of district finances).

District Expenditures (ALL FUNDS)

There are many different "Funds" in which a school district may deposit revenue and from which it may make expenditures. "Profiles 2010" reports revenues and expenditures using "ALL FUNDS." ALL FUNDS excludes Trust & Agency Fund and Bond Fund. Also, note that Debt Service, which is the major component of the Sinking Fund, has been accounted for separately to not adversely affect expenditure percentages in other areas. The expenditures are reported two

ways. First, expenditures in each category are reported as a percentage of the total expenditures and second as the actual dollars spent per ADM (See Appendix C in this report and the "Profiles 2010 State Report" for a further description of district finances).

Average HS Curriculum

Oklahoma high schools must offer a minimum of 38 units or courses per year although four units may be offered on a two year alternating plan. These courses may be broken down into the following six core areas plus electives: language arts, science, math, social studies, arts, and foreign languages or computer technology. This curriculum table looks at only the six core areas noted above. A more detailed explanation of course offerings can be found in the "Profiles 2010 State Report." This information is based on those high school sites covered in the "Profiles 2010" report series, which offer 10th grade, and above. For districts with junior high schools, the 9th grade course offerings of each junior high were added to the course offerings for each high school in the district. For districts with multiple high school sites, the number posted reflects the average number of courses offered in each subject area. However, for districts with $9^{th} - 10^{th}$ grade centers and $11^{th} - 12^{th}$ grade centers, the course offerings were summed at the district level.

Student Performance

All of the statistics in this section are based on the 1,778 schools included in the "Profiles 2010" report series unless otherwise noted. Alternative and special education centers are excluded because of their specialized missions.

Oklahoma Core Curriculum Tests

Results of the Oklahoma Core Curriculum tests, also referred to as the Criterion-Referenced Tests (CRT), are graphed for grades 3 through 8. Results are shown as the percentage of students scoring at, or above, the "Satisfactory" level set by the State Board of Education. The scores posted only include the results for "Regular Education – Full Academic Year (FAY)" students. "Regular Education – FAY" students equate to rank and file students that have attended the same school for at least one full year. The results include the scores from alternative sites. [SDE]

End-of-Instruction Tests

The End-of-Instruction (EOI) tests are administered to students as they complete Algebra I, English II, U.S. History, Biology I, Algebra II, Geometry and English III. The tests measure how well each student has mastered the course content as outlined in the Priority Academic Student Skills (PASS) curriculum. Results are shown as the percentage of students scoring at, or above, the "Satisfactory" level set by the State Board of Education. The scores posted only include the results for "Regular Education – Full Academic Year" students. The results include the scores from alternative sites. [SDE]

4-Year Dropout Rate

First, the total number of dropouts for a graduating class was calculated by adding the dropout counts (under age 19) for the 9th, 10th 11th and 12th grades over the previous four-year period, respectively. This sum was labeled "Legal Dropouts". The four-year dropout rate for a given graduating class is then generated by dividing "Legal Dropouts" by the sum of their graduates plus "Legal Dropouts". It is assumed that this denominator accounts for all members of the graduating class except for those who were dropped from the rolls for legitimate reasons. [SDE]

Senior Graduation Rate

The senior graduation rate is computed by dividing the number of graduates by the sum of the graduate count plus senior dropouts (under age 19). It is assumed that this denominator accounts for all seniors except for those who were dropped from the rolls for legitimate reasons. [SDE]

Average GPA of HS Seniors

Principals at each high school in the state were requested to report the average Grade Point Average (GPA) for their senior class. All comparative numbers (averages) are based solely on information submitted by high schools responding to the Office of Accountability survey. A weighted average based on 12th graders was used for all comparative averages and for districts with multiple high school sites. Schools not responding to the survey were not included in this calculation. [O of A]

Career-Tech Occupationally-Specific Program Participation Rate

This refers to the percent of the senior class that had enrolled in a Career-Tech's Occupationally-Specific Program (OSP) during their senior year. This number is the senior class OSP enrollment divided by total number of seniors. This information is based on those high school sites covered

in the "Profiles 2010" reports, which offer 12^{th} grade. [Department of Career and Technology Education (Career-Tech) / SDE]

Average ACT Score

The average ACT score of all 2009-10 high school graduates in the district having taken the ACT any time during their high school career. The ACT is scored on a scale of 1 to 36. A weighted average based on the number of students who took the ACT was used for districts with multiple high school sites. [OSRHE]

High School Graduates Completing Regents' College-Bound Curriculum

Principals were asked to report the number of 2009-10 high school graduates having completed the 15 units required for admission to Oklahoma public colleges and universities. This number was then divided by the number of 2009-10 graduates. Schools not responding to the Office of Accountability survey were not included in the calculation. [O of A / SDE]

Out-of-State College-Going Rate

Principals were asked to report the number of 2009-10 high school graduates who were planning to attend out-of-state colleges. This number was then divided by the number of 2009-10 graduates. Schools not responding to the Office of Accountability survey were not included in this calculation. [O of A / SDE]

Oklahoma College-Going Rate

The average number of graduates from the district attending an Oklahoma public college or university during the last three years. The rate used is referred to as the "Linear Rate" because it only includes those students who went directly from high school to college. A three-year running average is used in order to most accurately represent the college-going trends of students from smaller districts. Students included in this calculation were freshmen in the fall of 2006, 2007, or 2008. [OSRHE]


Oklahoma College Freshmen taking at least one remedial course in Math, English, Science, or Reading

The percentage of Oklahoma public college freshmen from each district who, during their freshman year, were required to take at least one remedial course in Math, English, Science, or Reading, before beginning college-level coursework in these areas. This calculation is also a three-year running average. Students included in this calculation were freshmen in the fall of 2007, 2008, or 2009. [OSRHE]

Oklahoma College Completion Rate

The college completion rate was calculated on students who enrolled for the fall semester after their graduation from high school and who were degree-seeking at that time. These students were then given three years to complete an associate's degree and six years to complete a bachelor's degree. The rate is based on a three-year running average, which means that some of the students involved in the study may have graduated from an Oklahoma high school as much as nine years ago. This calculation is based on students who were freshmen in the fall of 2001, 2002, or 2003. Because some high schools may have closed since this time, the rate includes only those students who graduated from a high school that was still open during the 2009-10 school year. [OSRHE]

APPENDIX A



County	District	Community Group	Page Number
ADAIR	BELL	H2	1
	CAVE SPRINGS	H2	2
	DAHLONEGAH	H2	3
	GREASY	H2	4
	MARYETTA	F2	5
	PEAVINE	H2	6
	ROCKY MOUNTAIN	H2	7
	SKELLY	H2	8
	STILWELL	E2	9
	WATTS	G2	10
	WESTVILLE	E2	11
	ZION	G2	12
ALFALFA	BURLINGTON	H1	13
	CHEROKEE	G1	14
	TIMBERLAKE	H2	15
ATOKA	ATOKA	F2	16
	CANEY	G2	17
	FARRIS	H2	18
	HARMONY	H2	19
	LANE	H2	20
	STRINGTOWN	G1	21
	TUSHKA	G2	22
BEAVER	BALKO	H1	23
DLAVLK	BEAVER	G1	24
	FORGAN	H2	25
	TURPIN	G2	26
BECKHAM	ELK CITY	D1	27
DECKHAM	ERICK	H1	28
	MERRITT	F1	29
	SAYRE	F1	30
BLAINE	CANTON	G2	31
DLAINE	GEARY	G2 G2	32
	OKEENE	G2 G1	33
	WATONGA	F2	33 34
BRYAN	ACHILLE	G2	35
DKIAN	BENNINGTON	G2 G2	35 36
	CADDO	G2 G2	30 37
	CALERA	F2	38
			38 39
	COLBERT	F2	
	DURANT POCK CREEK	D2	40
	ROCK CREEK	G2	41
CADDO	SILO	F2	42
CADDO	ANADARKO	E2	43
	BINGER-ONEY	G2	44
	BOONE-APACHE	F2	45
	CARNEGIE	F2	46
	CEMENT	G2	47
	CYRIL	G2	48
	FORT COBB-BROXTON	G2	49

County	District	Community Group	Page Number
CADDO (Continued)	GRACEMONT	H1	50
CADDO (Continued)	HINTON	F1	50 51
	HYDRO-EAKLY	G2	52 53
CANADIAN	LOOKEBA SICKLES	H2	53
CANADIAN	BANNER	H1	54
	CALUMET	G2	55
	DARLINGTON	G2	56
	EL RENO	D2	57
	MAPLE	H1	58
	MUSTANG	C1	59
	PIEDMONT	D1	60
	RIVERSIDE	H2	61
	UNION CITY	G1	62
	YUKON	C1	63
CARTER	ARDMORE	D2	64
	DICKSON	E1	65
	FOX	G2	66
	HEALDTON	F2	67
	LONE GROVE	E1	68
	PLAINVIEW	E1	69
	SPRINGER	H2	70
	WILSON	G2	71
	ZANEIS	G2	72
CHEROKEE	BRIGGS	G2	73
	GRAND VIEW	G2	74
	HULBERT	F2	75
	KEYS	F2	76
	LOWREY	H2	77
	NORWOOD	H2	78
	PEGGS	H2	79
	SHADY GROVE	H2	80
	TAHLEQUAH	D2	81
	TENKILLER	G2	82
	WOODALL	F2	83
CHOCTAW	BOSWELL	G2	84
0110 011111	FORT TOWSON	G2	85
	GOODLAND	H2	86
	GRANT	H2	87
	HUGO	E2	88
	SOPER	G2	89
	SWINK	H2	90
CIMARRON	BOISE CITY	G2	91
	FELT	H2	92
	KEYES	H2	93
	PLAINVIEW	H2 H2	93 94
CLEVELAND	LEXINGTON	H2 E2	94 95
CLEVELAND			
	LITTLE AXE	E2	96 07
	MOORE NORLE	B1	97
	NOBLE	D2	98

County	District	Community Group	Page Number
CLEVELAND (Continued)	NORMAN	B1	99
CLL VLLAND (Continued)	ROBIN HILL	H1	100
COAL	COALGATE	F2	101
COAL	COTTONWOOD	H2	102
	TUPELO	G2	102
COMANCHE	BISHOP	G2 G2	103
COMANCHE			
	CACHE	E1	105
	CHATTANOOGA	G1	106
	ELGIN	E1	107
	FLETCHER	G1	108
	FLOWER MOUND	G1	109
	GERONIMO	G2	110
	INDIAHOMA	G1	111
	LAWTON	B1	112
	STERLING	G1	113
COTTON	BIG PASTURE	H1	114
	TEMPLE	H2	115
	WALTERS	F1	116
CRAIG	BLUEJACKET	H2	117
	KETCHUM	F2	118
	VINITA	E2	119
	WELCH	G1	120
	WHITE OAK	F1	121
CREEK	ALLEN-BOWDEN	G2	122
	BRISTOW	E2	123
	DEPEW	G2	124
	DRUMRIGHT	F2	125
	GYPSY	H2	126
	KELLYVILLE	E2	127
	KIEFER	G1	128
	LONE STAR	F1	129
	MANNFORD	E2	130
	MILFAY	H2	131
	MOUNDS	F2	132
	OILTON	G2	133
	OLIVE	G2	134
	PRETTY WATER	G1	135
	SAPULPA	D1	136
CUSTER	ARAPAHO-BUTLER	G2	137
COSTER	CLINTON	D2	137
	THOMAS-FAY-CUSTER	G2	139
	WEATHERFORD	E1	139
DELAWARE	CLEORA	H1	140
DELAWARE			
	COLCORD	F2	142
	GROVE	D2	143
	JAY	E2	144
	KANSAS	F2	145
	KENWOOD	H2	146
	LEACH	H2	147

Commenter	District	Community	Page
County	District	Group	Number
DELAWARE (Continued)	MOSELEY	G2	148
	OAKS-MISSION	G2	149
DEWEY	SEILING	G1	150
	TALOGA	H2	151
	VICI	G1	152
ELLIS	ARNETT	H1	153
	FARGO	H2	154
	GAGE	H2	155
	SHATTUCK	G1	156
GARFIELD	CHISHOLM	F1	157
	COVINGTON-DOUGLAS	G2	158
	DRUMMOND	G 1	159
	ENID	C2	160
	GARBER	G1	161
	KREMLIN-HILLSDALE	G1	162
	PIONEER-PLEASANT VALE	F2	163
	WAUKOMIS	G1	164
GARVIN	ELMORE CITY-PERNELL	F1	165
	LINDSAY	E1	166
	MAYSVILLE	G2	167
	PAOLI	G2	168
	PAULS VALLEY	E2	169
	STRATFORD	F2	170
	WHITEBEAD	G2	171
	WYNNEWOOD	F2	172
GRADY	ALEX	G2	173
	AMBER-POCASSET	G1	174
	BRIDGE CREEK	E1	175
	CHICKASHA	D2	176
	FRIEND	H1	177
	MIDDLEBERG	H1	178
	MINCO	F1	179
	NINNEKAH	G2	180
	PIONEER	G1	181
	RUSH SPRINGS	F2	182
	TUTTLE	E1	183
	VERDEN	G2	184
GRANT	DEER CREEK-LAMONT	H1	185
	MEDFORD	H1	186
	POND CREEK-HUNTER	G1	187
	WAKITA	H2	188
GREER	GRANITE	G1	189
	MANGUM	F2	190
HARMON	HOLLIS	F2	191
HARPER	BUFFALO	G2	192
	LAVERNE	G1	193
HASKELL	KEOTA	G2	194
	KINTA	H2	195
	McCURTAIN	G2	196
	MCCORIAN	G2	190

County	District	Community Group	Page Number
HASKELL (Continued)	STIGLER	E2	197
m istizza (commucu)	WHITEFIELD	H2	198
HUGHES	CALVIN	H2	199
THE GILLS	DUSTIN	H2	200
	HOLDENVILLE	E2	201
	MOSS	G2	202
	STUART	G2	203
	WETUMKA	G2	204
JACKSON	ALTUS	D1	205
	BLAIR	G1	206
	DUKE	H2	207
	ELDORADO	H2	208
	NAVAJO	F1	209
	OLUSTEE	H2	210
JEFFERSON	RINGLING	G2	211
JLI I EKSOIV	RYAN	H2	212
	TERRAL	H2	213
	WAURIKA	G2	214
JOHNSTON	COLEMAN	H2	215
JOHNSTON	MANNSVILLE	H2	216
	MILBURN	H2	217
	MILL CREEK	H2	217
	RAVIA	H2	219
	TISHOMINGO	F2	219
	WAPANUCKA	H2	220
KAY	BLACKWELL	E2	221
KAI	BRAMAN	H2	223
	KILDARE	H2 H2	223
	NEWKIRK	F2	224
	PECKHAM	н2 Н2	225
	PONCA CITY	C2	227
	TONKAWA	F2	227
KINGFISHER	CASHION	г2 F1	228
KINGFISHER	DOVER	H2	230
	HENNESSEY	F2	230
	KINGFISHER	E1	231
	LOMEGA	H2	232
	OKARCHE	G1	233
KIOWA	HOBART	F2	234
KIOWA	LONE WOLF	н2 Н2	236
	MOUNTAIN VIEW-GOTEBO	H2 H2	230
LATIMER	SNYDER BUFFALO VALLEY	F2 H2	238 239
LATIVIEK			
	PANOLA PED OAK	G2	240
	RED OAK	H2	241
LaELODE	WILBURTON	F1	242
LeFLORE	ARKOMA	G2	243
	BOKOSHE	H2	244
	CAMERON	G2	245

		Community	Page
County	District	Group	Number
LeFLORE (Continued)	FANSHAWE	H2	246
	HEAVENER	E2	247
	HODGEN	G2	248
	HOWE	G2	249
	LeFLORE	H2	250
	MONROE	H2	251
	PANAMA	F2	252
	POCOLA	F2	253
	POTEAU	D2	254
	SHADY POINT	H2	255
	SPIRO	E2	256
	TALIHINA	F2	257
	WHITESBORO	H2	258
	WISTER	F2	259
LINCOLN	AGRA	G2	260
	CARNEY	H2	261
	CHANDLER	E1	262
	DAVENPORT	G2	263
	MEEKER	F1	264
	PRAGUE	E1	265
	STROUD	F2	266
	WELLSTON	F1	267
	WHITE ROCK	H2	268

County	District	Community Group	Page Number
LOGAN LOGAN	COYLE	G2 G10up	269
	CRESCENT	F2	270
	GUTHRIE	D2	270
	MULHALL-ORLANDO	H1	271
LOVE	GREENVILLE	H2	272
LOVE	MARIETTA	F2	273 274
	THACKERVILLE	G2	
			275
MAJOD	TURNER	G2	276
MAJOR	ALINE-CLEO	H2	277
	CIMARRON	G1	278
	FAIRVIEW	F1	279
	RINGWOOD	G2	280
MARSHALL	KINGSTON	E2	281
	MADILL	E2	282
MAYES	ADAIR	E1	283
	CHOUTEAU-MAZIE	F2	284
	LOCUST GROVE	E2	285
	OSAGE	G2	286
	PRYOR	D1	287
	SALINA	F2	288
	SPAVINAW	H2	289
	WICKLIFFE	H2	290
McCLAIN	BLANCHARD	E 1	291
	BYARS	H2	292
	DIBBLE	F2	293
	NEWCASTLE	E1	294
	PURCELL	E1	295
	WASHINGTON	F1	296
	WAYNE	F2	297
McCURTAIN McINTOSH	BATTIEST	G2	298
	BROKEN BOW	E2	299
	DENISON	G1	300
	EAGLETOWN	H2	301
	FOREST GROVE	H2	302
	GLOVER	H2	303
	HAWORTH	F2	304
	HOLLY CREEK	H2	305
	IDABEL	E2	306
	LUKFATA	G2	307
	SMITHVILLE	G2 G2	308
	VALLIANT	F2	309
	WATSON	г2 H2	310
		H2 G2	
	WRIGHT CITY		311
	CHECOTAH	E2	312
	EUFAULA	E2	313
	HANNA	H1	314
	MIDWAY	H2	315
	RYAL	H2	316
	STIDHAM	H2	317

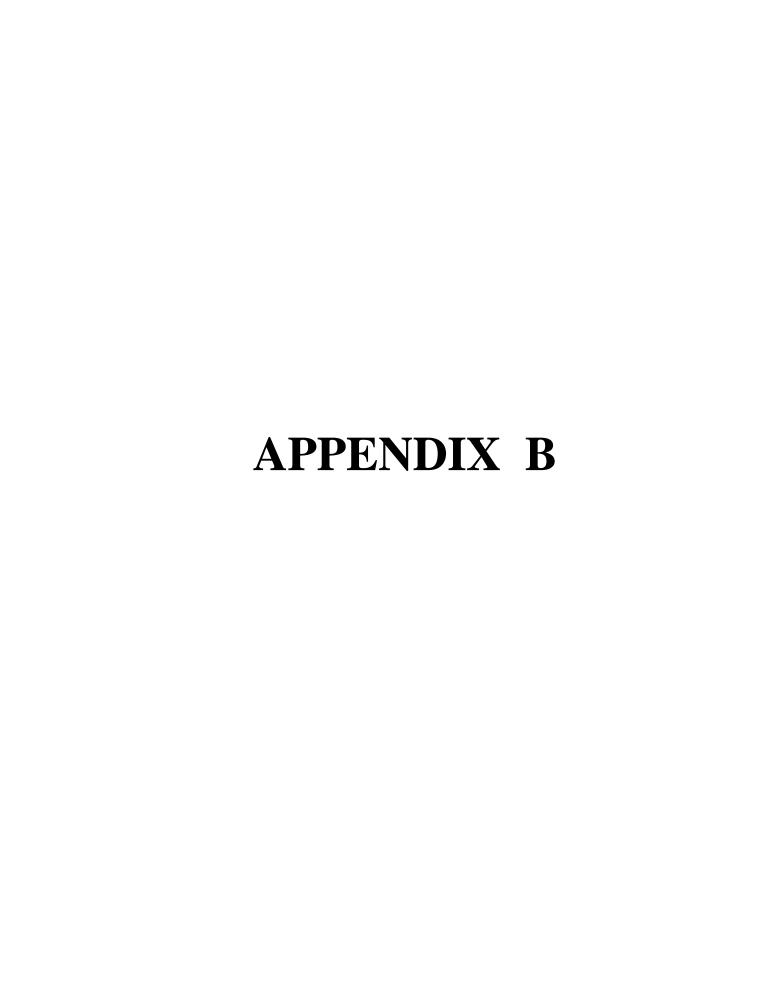
		Community	Page
County	District	Group	Number
MURRAY	DAVIS	F1	318
	SULPHUR	E2	319
MUSKOGEE	BOYNTON-MOTON	H2	320
	BRAGGS	H2	321
	FORT GIBSON	E1	322
	HASKELL	F2	323
	HILLDALE	E1	324
	MUSKOGEE	C2	325
	OKTAHA	F1	326
	PORUM	F2	327
	WAINWRIGHT	H2	328
	WARNER	F2	329
	WEBBERS FALLS	G2	330
NOBLE	BILLINGS	H2	331
	FRONTIER	G2	332
	MORRISON	F2	333
	PERRY	E1	334
NOWATA	NOWATA	E2	335
	OKLAHOMA UNION	F2	336
	SOUTH COFFEYVILLE	G2	337
OKFUSKEE	BEARDEN	H2	338
OIN OBILLE	BOLEY	H2	339
	GRAHAM	H1	340
	MASON	H2	341
	OKEMAH	F2	342
	PADEN	H2	343
	WELEETKA	G2	344
OKLAHOMA	BETHANY	E1	345
ORLA III O WA I	CHOCTAW/NICOMA PARK	D1	346
	CROOKED OAK	E2	347
	CRUTCHO	G2	348
	DEER CREEK	D1	349
	EDMOND	B1	350
	HARRAH	D1	351
	JONES	E1	352
	LUTHER	F2	353
	MIDWEST CITY-DEL CITY	B2	354
	MILLWOOD	F2	355
	OAKDALE	F1	356
	OKLAHOMA CITY	A2	357
	PUTNAM CITY	B2	358
	WESTERN HEIGHTS	D2	359
OKMULGEE	BEGGS	E2	360
ORMOLULL	DEWAR	G2	361
	HENRYETTA	E2	362
	MORRIS	E2 E1	363
	OKMULGEE	E2	364
	PRESTON	F1	365
	SCHULTER	H2	366
	SCHOLIER	112	300


	Volume 2 of 2		
		Community	Page
County	District	Group	Number
OKMULGEE (Continued)	TWIN HILLS	G 1	367
	WILSON	G2	368
OSAGE	ANDERSON	G2	369
	AVANT	H2	370
	BARNSDALL	G2	371
	BOWRING	H2	372
	HOMINY	F2	373
	McCORD	H2	374
	OSAGE HILLS	H2	375
	PAWHUSKA	F2	376
	PRUE	G2	377
	SHIDLER	H2	378
	WOODLAND	G2	379
	WYNONA	H2	380
OTTAWA	AFTON	G2	381
	COMMERCE	F2	382
	FAIRLAND	F2	383
	MIAMI	D2	384
	QUAPAW	F2	385
	TURKEY FORD	H2	386
	WYANDOTTE	F2	387
PAWNEE	CLEVELAND	E2	388
	JENNINGS	H2	389
	PAWNEE	F2	390
DAVNE	CUSHING	E2	390
PAYNE	GLENCOE	G2	391
	OAK GROVE	H1	
			393
	PERKINS-TRYON RIPLEY	E1	394
		G2	395
	STILLWATER	C1	396
DITTERDING	YALE	F2	397
PITTSBURG	CANADIAN	G2	398
	CROWDER	G2	399
	FRINK-CHAMBERS	G2	400
	HAILEYVILLE	G2	401
	HARTSHORNE	F2	402
	HAYWOOD	H2	403
	INDIANOLA	G2	404
	KIOWA	G1	405
	KREBS	G2	406
	McALESTER	D2	407
	PITTSBURG	H2	408
	QUINTON	F2	409
	SAVANNA	G1	410
	TANNEHILL	H1	411
PONTOTOC	ADA	D1	412
	ALLEN	G2	413
	BYNG	E2	414
	LATTA	F1	415

Country	District	Community	Page
County	District GENTER	Group	Number
PONTOTOC (Continued)	PICKETT-CENTER	H2	416
	ROFF	G2	417
	STONEWALL	G2	418
	VANOSS	F2	419
POTTAWATOMIE	ASHER	H2	420
	BETHEL	E1	421
	DALE	F1	422
	EARLSBORO	H2	423
	GROVE	G1	424
	MACOMB	G2	425
	MAUD	G2	426
	McLOUD	E1	427
	NORTH ROCK CREEK	F1	428
	PLEASANT GROVE	H2	429
	SHAWNEE	D2	430
	SOUTH ROCK CREEK	G1	431
	TECUMSEH	D2	432
	WANETTE	H2	433
PUSHMATAHA	ALBION	H2	434
	ANTLERS	E2	435
	CLAYTON	G2	436
	MOYERS	H2	437
	NASHOBA	H2	438
	RATTAN	G2	439
	TUSKAHOMA	H2	440
ROGER MILLS	CHEYENNE	G1	441
	HAMMON	G2	442
	LEEDEY	H1	443
	REYDON	H1	444
	SWEETWATER	H2	445
ROGERS	CATOOSA	D1	446
	CHELSEA	F2	447
	CLAREMORE	D1	448
	FOYIL	F2	449
	INOLA	E1	450
	JUSTUS-TIAWAH	F1	451
	OOLOGAH-TALALA	E1	452
	SEQUOYAH	E1	453
	VERDIGRIS	E1	454
SEMINOLE	BOWLEGS	G2	455
SEMINOLE	BUTNER	H2	456
	JUSTICE	H2	457
	KONAWA	F2	458
			459
	NEW LIMA	G2	
	PLEASANT GROVE	H2	460 461
	SASAKWA SEMINOLE	H2	461 462
	SEMINOLE	E2	462
	STROTHER	G2	463
	VARNUM	G2	464

	Volume 2 of 2		
		Community	Page
County	District	Group	Number
SEMINOLE (Continued)	WEWOKA	F2	465
SEQUOYAH	BELFONTE	H2	466
	BRUSHY	G2	467
	CENTRAL	F2	468
	GANS	G2	469
	GORE	F2	470
	LIBERTY	G2	471
	MARBLE CITY	H2	472
	MOFFETT	G2	473
	MULDROW	E2	474
	ROLAND	E2	475
	SALLISAW	D2	476
	VIAN	E2	477
STEPHENS	BRAY-DOYLE	G1	478
	CENTRAL HIGH	G1	479
	COMANCHE	E1	480
	DUNCAN	D1	481
	EMPIRE	F1	482
	GRANDVIEW	H1	483
	MARLOW	E1	484
	WARLOW VELMA-ALMA	G1	485
TEXAS	GOODWELL	H1	486
IEXAS	GUYMON	D2	487
	HARDESTY	H2	488
	HOOKER	F2	489
	OPTIMA STEP A ICCUIT	H2	490
	STRAIGHT	H1	491
	TEXHOMA	G1	492
	TYRONE	H2	493
	YARBROUGH	H2	494
TILLMAN	DAVIDSON	H2	495
	FREDERICK	F2	496
	GRANDFIELD	G2	497
	TIPTON	G2	498
TULSA	BERRYHILL	E1	499
	BIXBY	D1	500
	BROKEN ARROW	B1	501
	COLLINSVILLE	D1	502
	GLENPOOL	D1	503
	JENKS	B1	504
	KEYSTONE	G2	505
	LIBERTY	F1	506
	OWASSO	C1	507
	SAND SPRINGS	C2	508
	SKIATOOK	D1	509
	SPERRY	E2	510
	TULSA	A2	511
	UNION	B1	512
WAGONER	COWETA	D1	513
		-	

		Community	Page
County	District	Group	Number
WAGONER (Continued)	OKAY	G2	514
	PORTER CONSOLIDATED	F2	515
	WAGONER	D2	516
WASHINGTON	BARTLESVILLE	C1	517
	CANEY VALLEY	F2	518
	COPAN	G1	519
	DEWEY	E1	520
WASHITA	BURNS FLAT-DILL CITY	F2	521
	CANUTE	G2	522
	CORDELL	F2	523
	SENTINEL	G2	524
	WASHITA HEIGHTS	H2	525
WOODS	ALVA	F1	526
	FREEDOM	H1	527
	WAYNOKA	H1	528
WOODWARD	FORT SUPPLY	H1	529
	MOORELAND	G1	530
	SHARON-MUTUAL	G1	531
	WOODWARD	D1	532





Community				Page
Group	County	District	Book	Number
A2	OKLAHOMA	OKLAHOMA CITY	Volume 2	357
A2	TULSA	TULSA	Volume 2	511
B1	CLEVELAND	MOORE	Volume 1	97
B1	CLEVELAND	NORMAN	Volume 1	99
B1	COMANCHE	LAWTON	Volume 1	112
B1	OKLAHOMA	EDMOND	Volume 2	350
B1	TULSA	BROKEN ARROW	Volume 2	501
B1	TULSA	JENKS	Volume 2	504
B1	TULSA	UNION	Volume 2	512
B2	OKLAHOMA	MIDWEST CITY-DEL CITY	Volume 2	354
B2	OKLAHOMA	PUTNAM CITY	Volume 2	358
D2			Volume 2	330
C1	CANADIAN	MUSTANG	Volume 1	59
C1	CANADIAN	YUKON	Volume 1	63
C1	PAYNE	STILLWATER	Volume 2	396
C1	TULSA	OWASSO	Volume 2	507
C1	WASHINGTON	BARTLESVILLE	Volume 2	517
C2	GARFIELD	ENID	Volume 1	160
C2	KAY	PONCA CITY	Volume 1	227
C2	MUSKOGEE	MUSKOGEE	Volume 2	325
C2	TULSA	SAND SPRINGS	Volume 2	508
D1	BECKHAM	ELK CITY	Volume 1	27
D1	CANADIAN	PIEDMONT	Volume 1	60
D1	CREEK	SAPULPA	Volume 1	136
D1	JACKSON	ALTUS	Volume 1	205
D1	MAYES	PRYOR	Volume 2	287
D1	OKLAHOMA	CHOCTAW/NICOMA PARK	Volume 2	346
D1	OKLAHOMA	DEER CREEK	Volume 2	349
D1	OKLAHOMA	HARRAH	Volume 2	351
D1	PONTOTOC	ADA	Volume 2	412
D1	ROGERS	CATOOSA	Volume 2	446
D1	ROGERS	CLAREMORE	Volume 2	448
D1	STEPHENS	DUNCAN	Volume 2	481
D1	TULSA	BIXBY	Volume 2	500
D1	TULSA	COLLINSVILLE	Volume 2	502
D1	TULSA	GLENPOOL	Volume 2	503
D1	TULSA	SKIATOOK	Volume 2	509
D1	WAGONER	COWETA	Volume 2	513
D1	WOODWARD	WOODWARD	Volume 2	532
D2	BRYAN	DURANT	Volume 1	40
D2	CANADIAN	EL RENO	Volume 1	57
D2	CARTER	ARDMORE	Volume 1	64
D2	CHEROKEE	TAHLEQUAH	Volume 1	81
D2	CLEVELAND	NOBLE	Volume 1	98
D2	CUSTER	CLINTON	Volume 1	138

Community				Page
Group	County	District	Book	Number
D2	DELAWARE	GROVE	Volume 1	143
D2	GRADY	CHICKASHA	Volume 1	176
D2	LeFLORE	POTEAU	Volume 1	254
D2	LOGAN	GUTHRIE	Volume 2	271
D2	OKLAHOMA	WESTERN HEIGHTS	Volume 2	359
D2	OTTAWA	MIAMI	Volume 2	384
D2	PITTSBURG	McALESTER	Volume 2	407
D2	POTTAWATOMIE	SHAWNEE	Volume 2	430
D2	POTTAWATOMIE	TECUMSEH	Volume 2	432
D2	SEQUOYAH	SALLISAW	Volume 2	476
D2	TEXAS	GUYMON	Volume 2	487
D2	WAGONER	WAGONER	Volume 2	516
E1	CARTER	DICKSON	Volume 1	65
E1	CARTER	LONE GROVE	Volume 1	68
E1	CARTER	PLAINVIEW	Volume 1	69
E1	COMANCHE	CACHE	Volume 1	105
E1	COMANCHE	ELGIN	Volume 1	107
E1	CUSTER	WEATHERFORD	Volume 1	140
E1	GARVIN	LINDSAY	Volume 1	166
E1	GRADY	BRIDGE CREEK	Volume 1	175
E1	GRADY	TUTTLE	Volume 1	183
E1	KINGFISHER	KINGFISHER	Volume 1	232
E1	LINCOLN	CHANDLER	Volume 1	262
E1	LINCOLN	PRAGUE	Volume 1	265
E1	MAYES	ADAIR	Volume 2	283
E1	McCLAIN	BLANCHARD	Volume 2	291
E1	McCLAIN	NEWCASTLE	Volume 2	294
E1	McCLAIN	PURCELL	Volume 2	295
E1	MUSKOGEE	FORT GIBSON	Volume 2	322
E1	MUSKOGEE	HILLDALE	Volume 2	324
E1	NOBLE	PERRY	Volume 2	334
E1	OKLAHOMA	BETHANY	Volume 2	345
E1	OKLAHOMA	JONES	Volume 2	352
E1	OKMULGEE	MORRIS	Volume 2	363
E1	PAYNE	PERKINS-TRYON	Volume 2	394
E1	POTTAWATOMIE	BETHEL	Volume 2	421
E1	POTTAWATOMIE	McLOUD	Volume 2	427
E1	ROGERS	INOLA	Volume 2	450
E1	ROGERS	OOLOGAH-TALALA	Volume 2	452
E1	ROGERS	SEQUOYAH	Volume 2	453
E1	ROGERS	VERDIGRIS	Volume 2	454
E1	STEPHENS	COMANCHE	Volume 2	480
E1	STEPHENS	MARLOW	Volume 2	484
E1	TULSA	BERRYHILL	Volume 2	499
E1	WASHINGTON	DEWEY	Volume 2	520
E2	ADAIR	STILWELL	Volume 1	9
E2	ADAIR	WESTVILLE	Volume 1	11
E2	CADDO	ANADARKO	Volume 1	43
112	C.IDDO		volume 1	r J

Community				Page
Group	County	District	Book	Number
E2	CHOCTAW	HUGO	Volume 1	88
E2	CLEVELAND	LEXINGTON	Volume 1	95
E2	CLEVELAND	LITTLE AXE	Volume 1	96
E2	CRAIG	VINITA	Volume 1	119
E2	CREEK	BRISTOW	Volume 1	123
E2	CREEK	KELLYVILLE	Volume 1	127
E2	CREEK	MANNFORD	Volume 1	130
E2	DELAWARE	JAY	Volume 1	144
E2	GARVIN	PAULS VALLEY	Volume 1	169
E2	HASKELL	STIGLER	Volume 1	197
E2	HUGHES	HOLDENVILLE	Volume 1	201
E2	KAY	BLACKWELL	Volume 1	222
E2	LeFLORE	HEAVENER	Volume 1	247
E2	LeFLORE	SPIRO	Volume 1	256
E2	MARSHALL	KINGSTON	Volume 2	281
E2	MARSHALL	MADILL	Volume 2	282
E2	MAYES	LOCUST GROVE	Volume 2	285
E2	McCURTAIN	BROKEN BOW	Volume 2	299
E2	McCURTAIN	IDABEL	Volume 2	306
E2	McINTOSH	СНЕСОТАН	Volume 2	312
E2	McINTOSH	EUFAULA	Volume 2	313
E2	MURRAY	SULPHUR	Volume 2	319
E2	NOWATA	NOWATA	Volume 2	335
E2	OKLAHOMA	CROOKED OAK	Volume 2	347
E2	OKMULGEE	BEGGS	Volume 2	360
E2	OKMULGEE	HENRYETTA	Volume 2	362
E2	OKMULGEE	OKMULGEE	Volume 2	364
E2	PAWNEE	CLEVELAND	Volume 2	388
E2	PAYNE	CUSHING	Volume 2	391
E2	PONTOTOC	BYNG	Volume 2	414
E2	PUSHMATAHA	ANTLERS	Volume 2	435
E2	SEMINOLE	SEMINOLE	Volume 2	462
E2	SEQUOYAH	MULDROW	Volume 2	474
E2	SEQUOYAH	ROLAND	Volume 2	475
E2	SEQUOYAH	VIAN	Volume 2	477
E2	TULSA	SPERRY	Volume 2	510
F1	BECKHAM	MERRITT	Volume 1	29
F1	BECKHAM	SAYRE	Volume 1	30
F1	CADDO	HINTON	Volume 1	51
F1	COTTON	WALTERS	Volume 1	116
F1	CRAIG	WHITE OAK	Volume 1	121
F1	CREEK	LONE STAR	Volume 1	129
F1	GARFIELD	CHISHOLM	Volume 1	157
F1	GARVIN	ELMORE CITY-PERNELL	Volume 1	165
F1	GRADY	MINCO	Volume 1	179
F1	JACKSON	NAVAJO	Volume 1	209
F1	KINGFISHER	CASHION	Volume 1	229
F1	LATIMER	WILBURTON	Volume 1	242
F1	LINCOLN	MEEKER	Volume 1	264

Community				Page
Group	County	District	Book	Number
F1	LINCOLN	WELLSTON	Volume 1	267
F1	MAJOR	FAIRVIEW	Volume 2	279
F1	McCLAIN	WASHINGTON	Volume 2	296
F1	MURRAY	DAVIS	Volume 2	318
F1	MUSKOGEE	OKTAHA	Volume 2	326
F1	OKLAHOMA	OAKDALE	Volume 2	356
F1	OKMULGEE	PRESTON	Volume 2	365
F1	PONTOTOC	LATTA	Volume 2	415
F1	POTTAWATOMIE	DALE	Volume 2	422
F1	POTTAWATOMIE	NORTH ROCK CREEK	Volume 2	428
F1	ROGERS	JUSTUS-TIAWAH	Volume 2	451
F1	STEPHENS	EMPIRE	Volume 2	482
F1	TULSA	LIBERTY	Volume 2	506
F1	WOODS	ALVA	Volume 2	526
F2	ADAIR	MARYETTA	Volume 1	5
F2	ATOKA	ATOKA	Volume 1	16
F2	BLAINE	WATONGA	Volume 1	34
F2	BRYAN	CALERA	Volume 1	38
F2	BRYAN	COLBERT	Volume 1	39
F2	BRYAN	SILO	Volume 1	42
F2	CADDO	BOONE-APACHE	Volume 1	45
F2	CADDO	CARNEGIE	Volume 1	46
F2	CARTER	HEALDTON	Volume 1	67
F2	CHEROKEE	HULBERT	Volume 1	75
F2	CHEROKEE	KEYS	Volume 1	76
F2	CHEROKEE	WOODALL	Volume 1	83
F2	COAL	COALGATE	Volume 1	101
F2	CRAIG	KETCHUM	Volume 1	118
F2	CREEK	DRUMRIGHT	Volume 1	125
F2	CREEK	MOUNDS	Volume 1	132
F2	DELAWARE	COLCORD	Volume 1	142
F2	DELAWARE	KANSAS	Volume 1	145
F2	GARFIELD	PIONEER-PLEASANT VALE	Volume 1	163
F2	GARVIN	STRATFORD	Volume 1	170
F2	GARVIN	WYNNEWOOD	Volume 1	172
F2	GRADY	RUSH SPRINGS	Volume 1	182
F2	GREER	MANGUM	Volume 1	190
F2	HARMON	HOLLIS	Volume 1	191
F2	JOHNSTON	TISHOMINGO	Volume 1	220
F2	KAY	NEWKIRK	Volume 1	225
F2	KAY	TONKAWA	Volume 1	228
F2	KINGFISHER	HENNESSEY	Volume 1	231
F2	KIOWA	HOBART	Volume 1	235
F2	KIOWA	SNYDER	Volume 1	238
F2	LeFLORE	PANAMA	Volume 1	252
F2	LeFLORE	POCOLA	Volume 1	253
F2	LeFLORE	TALIHINA	Volume 1	257
F2	LeFLORE	WISTER	Volume 1	259
F2	LINCOLN	STROUD	Volume 1	266

Community				Page
Group	County	District	Book	Number
F2	LOGAN	CRESCENT	Volume 2	270
F2	LOVE	MARIETTA	Volume 2	274
F2	MAYES	CHOUTEAU-MAZIE	Volume 2	284
F2	MAYES	SALINA	Volume 2	288
F2	McCLAIN	DIBBLE	Volume 2	293
F2	McCLAIN	WAYNE	Volume 2	297
F2	McCURTAIN	HAWORTH	Volume 2	304
F2	McCURTAIN	VALLIANT	Volume 2	309
F2	MUSKOGEE	HASKELL	Volume 2	323
F2	MUSKOGEE	PORUM	Volume 2	327
F2	MUSKOGEE	WARNER	Volume 2	329
F2	NOBLE	MORRISON	Volume 2	333
F2	NOWATA	OKLAHOMA UNION	Volume 2	336
F2	OKFUSKEE	OKEMAH	Volume 2	342
F2	OKLAHOMA	LUTHER	Volume 2	353
F2	OKLAHOMA	MILLWOOD	Volume 2	355
F2	OSAGE	HOMINY	Volume 2	373
F2	OSAGE	PAWHUSKA	Volume 2	376
F2	OTTAWA	COMMERCE	Volume 2	382
F2	OTTAWA	FAIRLAND	Volume 2	383
F2	OTTAWA	QUAPAW	Volume 2	385
F2	OTTAWA	WYANDOTTE	Volume 2	387
F2	PAWNEE	PAWNEE	Volume 2	390
F2	PAYNE	YALE	Volume 2	397
F2	PITTSBURG	HARTSHORNE	Volume 2	402
F2	PITTSBURG	QUINTON	Volume 2	409
F2	PONTOTOC	VANOSS	Volume 2	419
F2	ROGERS	CHELSEA	Volume 2	447
F2	ROGERS	FOYIL	Volume 2	449
F2	SEMINOLE	KONAWA	Volume 2	458
F2	SEMINOLE	WEWOKA	Volume 2	465
F2	SEQUOYAH	CENTRAL	Volume 2	468
F2	SEQUOYAH	GORE	Volume 2	470
F2	TEXAS	HOOKER	Volume 2	489
F2	TILLMAN	FREDERICK	Volume 2	496
F2	WAGONER	PORTER CONSOLIDATED	Volume 2	515
F2	WASHINGTON	CANEY VALLEY	Volume 2	518
F2	WASHITA	BURNS FLAT-DILL CITY	Volume 2	521
F2	WASHITA	CORDELL	Volume 2	523
1 2	WISHIII	CORDEDE	Volume 2	323
G1	ALFALFA	CHEROKEE	Volume 1	14
G1	ATOKA	STRINGTOWN	Volume 1	21
G1	BEAVER	BEAVER	Volume 1	24
G1	BLAINE	OKEENE	Volume 1	33
G1	CANADIAN	UNION CITY	Volume 1	62
G1	COMANCHE	CHATTANOOGA	Volume 1	106
G1	COMANCHE	FLETCHER	Volume 1	108
G1 G1	COMANCHE	FLOWER MOUND	Volume 1	108
G1 G1	COMANCHE	INDIAHOMA	Volume 1	109
G1	COMANCHE	STERLING	Volume 1	111
GI	COMANCHE	STERLING	volume 1	113

Community				Page
Group	County	District	Book	Number
G1	CRAIG	WELCH	Volume 1	120
G1	CREEK	KIEFER	Volume 1	128
G1	CREEK	PRETTY WATER	Volume 1	135
G1	DEWEY	SEILING	Volume 1	150
G1	DEWEY	VICI	Volume 1	152
G1	ELLIS	SHATTUCK	Volume 1	156
G1	GARFIELD	DRUMMOND	Volume 1	159
G1	GARFIELD	GARBER	Volume 1	161
G1	GARFIELD	KREMLIN-HILLSDALE	Volume 1	162
G1	GARFIELD	WAUKOMIS	Volume 1	164
G1	GRADY	AMBER-POCASSET	Volume 1	174
G1	GRADY	PIONEER	Volume 1	181
G1	GRANT	POND CREEK-HUNTER	Volume 1	187
G1	GREER	GRANITE	Volume 1	189
G1	HARPER	LAVERNE	Volume 1	193
G1	JACKSON	BLAIR	Volume 1	206
G1	KINGFISHER	OKARCHE	Volume 1	234
G1	MAJOR	CIMARRON	Volume 2	278
G1	McCURTAIN	DENISON	Volume 2	300
G1	OKMULGEE	TWIN HILLS	Volume 2	367
G1	PITTSBURG	KIOWA	Volume 2	405
G1	PITTSBURG	SAVANNA	Volume 2	410
G1	POTTAWATOMIE	GROVE	Volume 2	424
G1	POTTAWATOMIE	SOUTH ROCK CREEK	Volume 2	431
G1	ROGER MILLS	CHEYENNE	Volume 2	441
G1	STEPHENS	BRAY-DOYLE	Volume 2	478
G1	STEPHENS	CENTRAL HIGH	Volume 2	479
G1	STEPHENS	VELMA-ALMA	Volume 2	485
G1	TEXAS	TEXHOMA	Volume 2	492
G1	WASHINGTON	COPAN	Volume 2	519
G1	WOODWARD	MOORELAND	Volume 2	530
G1	WOODWARD	SHARON-MUTUAL	Volume 2	531
G2	ADAIR	WATTS	Volume 1	10
G2	ADAIR	ZION	Volume 1	12
G2	ATOKA	CANEY	Volume 1	17
G2	ATOKA	TUSHKA	Volume 1	22
G2	BEAVER	TURPIN	Volume 1	26
G2	BLAINE	CANTON	Volume 1	31
G2	BLAINE	GEARY	Volume 1	32
G2	BRYAN	ACHILLE	Volume 1	35
G2	BRYAN	BENNINGTON	Volume 1	36
G2	BRYAN	CADDO	Volume 1	37
G2	BRYAN	ROCK CREEK	Volume 1	41
G2	CADDO	BINGER-ONEY	Volume 1	44
G2	CADDO	CEMENT	Volume 1	47
G2	CADDO	CYRIL	Volume 1	48
G2	CADDO	FORT COBB-BROXTON	Volume 1	49
G2	CADDO	HYDRO-EAKLY	Volume 1	52
G2	CANADIAN	CALUMET	Volume 1	55

Community				Page
Group	County	District	Book	Number
G2	CANADIAN	DARLINGTON	Volume 1	56
G2	CARTER	FOX	Volume 1	66
G2	CARTER	WILSON	Volume 1	71
G2	CARTER	ZANEIS	Volume 1	72
G2	CHEROKEE	BRIGGS	Volume 1	73
G2	CHEROKEE	GRAND VIEW	Volume 1	74
G2	CHEROKEE	TENKILLER	Volume 1	82
G2	CHOCTAW	BOSWELL	Volume 1	84
G2	CHOCTAW	FORT TOWSON	Volume 1	85
G2	CHOCTAW	SOPER	Volume 1	89
G2	CIMARRON	BOISE CITY	Volume 1	91
G2	COAL	TUPELO	Volume 1	103
G2	COMANCHE	BISHOP	Volume 1	104
G2	COMANCHE	GERONIMO	Volume 1	110
G2	CREEK	ALLEN-BOWDEN	Volume 1	122
G2	CREEK	DEPEW	Volume 1	124
G2	CREEK	OILTON	Volume 1	133
G2	CREEK	OLIVE	Volume 1	134
G2	CUSTER	ARAPAHO-BUTLER	Volume 1	137
G2	CUSTER	THOMAS-FAY-CUSTER	Volume 1	139
G2	DELAWARE	MOSELEY	Volume 1	148
G2	DELAWARE	OAKS-MISSION	Volume 1	149
G2	GARFIELD	COVINGTON-DOUGLAS	Volume 1	158
G2	GARVIN	MAYSVILLE	Volume 1	167
G2	GARVIN	PAOLI	Volume 1	168
G2	GARVIN	WHITEBEAD	Volume 1	171
G2	GRADY	ALEX	Volume 1	173
G2	GRADY	NINNEKAH	Volume 1	180
G2	GRADY	VERDEN	Volume 1	184
G2	HARPER	BUFFALO	Volume 1	192
G2	HASKELL	KEOTA	Volume 1	194
G2	HASKELL	McCURTAIN	Volume 1	196
G2	HUGHES	MOSS	Volume 1	202
G2	HUGHES	STUART	Volume 1	203
G2	HUGHES	WETUMKA	Volume 1	204
G2	JEFFERSON	RINGLING	Volume 1	211
G2	JEFFERSON	WAURIKA	Volume 1	214
G2	LATIMER	PANOLA	Volume 1	240
G2	LeFLORE	ARKOMA	Volume 1	243
G2	LeFLORE	CAMERON	Volume 1	245
G2	LeFLORE	HODGEN	Volume 1	248
G2	LeFLORE	HOWE	Volume 1	249
G2	LINCOLN	AGRA	Volume 1	260
G2	LINCOLN	DAVENPORT	Volume 1	263
G2	LOGAN	COYLE	Volume 2	269
G2	LOVE	THACKERVILLE	Volume 2	275
G2	LOVE	TURNER	Volume 2	276
G2	MAJOR	RINGWOOD	Volume 2	280
G2	MAYES	OSAGE	Volume 2	286
G2	McCURTAIN	BATTIEST	Volume 2	298
02	1/10/00/11/11/1	DITTILLY I	Volume 2	270

Community				Page
Group	County	District	Book	Number
G2	McCURTAIN	LUKFATA	Volume 2	307
G2	McCURTAIN	SMITHVILLE	Volume 2	308
G2	McCURTAIN	WRIGHT CITY	Volume 2	311
G2	MUSKOGEE	WEBBERS FALLS	Volume 2	330
G2	NOBLE	FRONTIER	Volume 2	332
G2	NOWATA	SOUTH COFFEYVILLE	Volume 2	337
G2	OKFUSKEE	WELEETKA	Volume 2	344
G2	OKLAHOMA	CRUTCHO	Volume 2	348
G2	OKMULGEE	DEWAR	Volume 2	361
G2	OKMULGEE	WILSON	Volume 2	368
G2	OSAGE	ANDERSON	Volume 2	369
G2	OSAGE	BARNSDALL	Volume 2	371
G2	OSAGE	PRUE	Volume 2	377
G2	OSAGE	WOODLAND	Volume 2	379
G2	OTTAWA	AFTON	Volume 2	381
G2	PAYNE	GLENCOE	Volume 2	392
G2	PAYNE	RIPLEY	Volume 2	395
G2	PITTSBURG	CANADIAN	Volume 2	398
G2	PITTSBURG	CROWDER	Volume 2	399
G2	PITTSBURG	FRINK-CHAMBERS	Volume 2	400
G2	PITTSBURG	HAILEYVILLE	Volume 2	401
G2	PITTSBURG	INDIANOLA	Volume 2	404
G2	PITTSBURG	KREBS	Volume 2	406
G2	PONTOTOC	ALLEN	Volume 2	413
G2	PONTOTOC	ROFF	Volume 2	417
G2	PONTOTOC	STONEWALL	Volume 2	418
G2	POTTAWATOMIE	MACOMB	Volume 2	425
G2	POTTAWATOMIE	MAUD	Volume 2	426
G2	PUSHMATAHA	CLAYTON	Volume 2	436
G2	PUSHMATAHA	RATTAN	Volume 2	439
G2	ROGER MILLS	HAMMON	Volume 2	442
G2	SEMINOLE	BOWLEGS	Volume 2	455
G2	SEMINOLE	NEW LIMA	Volume 2	459
G2	SEMINOLE	STROTHER	Volume 2	463
G2	SEMINOLE	VARNUM	Volume 2	464
G2	SEQUOYAH	BRUSHY	Volume 2	467
G2	SEQUOYAH	GANS	Volume 2	469
G2	SEQUOYAH	LIBERTY	Volume 2	471
G2	SEQUOYAH	MOFFETT	Volume 2	473
G2	TILLMAN	GRANDFIELD	Volume 2	497
G2	TILLMAN	TIPTON	Volume 2	498
G2	TULSA	KEYSTONE	Volume 2	505
G2	WAGONER	OKAY	Volume 2	514
G2	WASHITA	CANUTE	Volume 2	522
G2	WASHITA	SENTINEL	Volume 2	524
H1	ALFALFA	BURLINGTON	Volume 1	13
H1	BEAVER	BALKO	Volume 1	23
H1	BECKHAM	ERICK	Volume 1	28
H1	CADDO	GRACEMONT	Volume 1	50
111	CUDDO	GRACEMONI	v Olulle 1	30


Community				Page
Group	County	District	Book	Number
H1	CANADIAN	BANNER	Volume 1	54
H1	CANADIAN	MAPLE	Volume 1	58
H1	CLEVELAND	ROBIN HILL	Volume 1	100
H1	COTTON	BIG PASTURE	Volume 1	114
H1	DELAWARE	CLEORA	Volume 1	141
H1	ELLIS	ARNETT	Volume 1	153
H1	GRADY	FRIEND	Volume 1	177
H1	GRADY	MIDDLEBERG	Volume 1	178
H1	GRANT	DEER CREEK-LAMONT	Volume 1	185
H1	GRANT	MEDFORD	Volume 1	186
H1	LOGAN	MULHALL-ORLANDO	Volume 2	272
H1	McINTOSH	HANNA	Volume 2	314
H1	OKFUSKEE	GRAHAM	Volume 2	340
H1	PAYNE	OAK GROVE	Volume 2	393
H1	PITTSBURG	TANNEHILL	Volume 2	411
H1	ROGER MILLS	LEEDEY	Volume 2	443
H1	ROGER MILLS	REYDON	Volume 2	444
H1	STEPHENS	GRANDVIEW	Volume 2	483
H1	TEXAS	GOODWELL	Volume 2	486
H1	TEXAS	STRAIGHT	Volume 2	491
H1	WOODS	FREEDOM	Volume 2	527
H1	WOODS	WAYNOKA	Volume 2	528
H1	WOODWARD	FORT SUPPLY	Volume 2	529
H2	ADAIR	BELL	Volume 1	1
H2	ADAIR	CAVE SPRINGS	Volume 1	2
H2	ADAIR	DAHLONEGAH	Volume 1	3
H2	ADAIR	GREASY	Volume 1	4
H2	ADAIR	PEAVINE	Volume 1	6
H2	ADAIR	ROCKY MOUNTAIN	Volume 1	7
H2	ADAIR	SKELLY	Volume 1	8
H2	ALFALFA	TIMBERLAKE	Volume 1	15
H2	ATOKA	FARRIS	Volume 1	18
H2	ATOKA	HARMONY	Volume 1	19
H2	ATOKA	LANE	Volume 1	20
H2	BEAVER	FORGAN	Volume 1	25
H2	CADDO	LOOKEBA SICKLES	Volume 1	53
H2	CANADIAN	RIVERSIDE	Volume 1	61
H2	CARTER	SPRINGER	Volume 1	70
H2	CHEROKEE	LOWREY	Volume 1	77
H2	CHEROKEE	NORWOOD	Volume 1	78
H2	CHEROKEE	PEGGS	Volume 1	79
H2	CHEROKEE	SHADY GROVE	Volume 1	80
H2	CHOCTAW	GOODLAND	Volume 1	86
H2	CHOCTAW	GRANT	Volume 1	87
H2	CHOCTAW	SWINK	Volume 1	90
H2	CIMARRON	FELT	Volume 1	92
H2	CIMARRON	KEYES	Volume 1	93
H2	CIMARRON	PLAINVIEW	Volume 1	94
H2	COAL	COTTONWOOD	Volume 1	102

Community				Page
Group	County	District	Book	Number
H2	COTTON	TEMPLE	Volume 1	115
H2	CRAIG	BLUEJACKET	Volume 1	117
H2	CREEK	GYPSY	Volume 1	126
H2	CREEK	MILFAY	Volume 1	131
H2	DELAWARE	KENWOOD	Volume 1	146
H2	DELAWARE	LEACH	Volume 1	147
H2	DEWEY	TALOGA	Volume 1	151
H2	ELLIS	FARGO	Volume 1	154
H2	ELLIS	GAGE	Volume 1	155
H2	GRANT	WAKITA	Volume 1	188
H2	HASKELL	KINTA	Volume 1	195
H2	HASKELL	WHITEFIELD	Volume 1	198
H2	HUGHES	CALVIN	Volume 1	199
H2	HUGHES	DUSTIN	Volume 1	200
H2	JACKSON	DUKE	Volume 1	207
H2	JACKSON	ELDORADO	Volume 1	208
H2	JACKSON	OLUSTEE	Volume 1	210
H2	JEFFERSON	RYAN	Volume 1	212
H2	JEFFERSON	TERRAL	Volume 1	213
H2	JOHNSTON	COLEMAN	Volume 1	215
H2	JOHNSTON	MANNSVILLE	Volume 1	216
H2	JOHNSTON	MILBURN	Volume 1	217
H2	JOHNSTON	MILL CREEK	Volume 1	218
H2	JOHNSTON	RAVIA	Volume 1	219
H2	JOHNSTON	WAPANUCKA	Volume 1	221
H2	KAY	BRAMAN	Volume 1	223
H2	KAY	KILDARE	Volume 1	224
H2	KAY	PECKHAM	Volume 1	226
H2	KINGFISHER	DOVER	Volume 1	230
H2	KINGFISHER	LOMEGA	Volume 1	233
H2	KIOWA	LONE WOLF	Volume 1	236
H2	KIOWA	MOUNTAIN VIEW-GOTEBO	Volume 1	237
H2	LATIMER	BUFFALO VALLEY	Volume 1	239
H2	LATIMER	RED OAK	Volume 1	241
H2	LeFLORE	BOKOSHE	Volume 1	244
H2	LeFLORE	FANSHAWE	Volume 1	246
H2	LeFLORE	LeFLORE	Volume 1	250
H2	LeFLORE	MONROE	Volume 1	251
H2	LeFLORE	SHADY POINT	Volume 1	255
H2	LeFLORE	WHITESBORO	Volume 1	258
H2	LINCOLN	CARNEY	Volume 1	261
H2	LINCOLN	WHITE ROCK	Volume 1	268
H2	LOVE	GREENVILLE	Volume 1 Volume 2	273
H2 H2	MAJOR	ALINE-CLEO	Volume 2 Volume 2	273
н2 Н2	MAYES	SPAVINAW	Volume 2	289
H2 H2			Volume 2 Volume 2	289 290
	MAYES McCLAIN	WICKLIFFE		
H2	McCLAIN McCLIPTAIN	BYARS FACLETOWN	Volume 2	292 201
H2	McCURTAIN	EAGLETOWN FOREST CROVE	Volume 2	301
H2	McCURTAIN	FOREST GROVE	Volume 2	302
H2	McCURTAIN	GLOVER	Volume 2	303

Community				Page
Group	County	District	Book	Number
H2	McCURTAIN	HOLLY CREEK	Volume 2	305
H2	McCURTAIN	WATSON	Volume 2	310
H2	McINTOSH	MIDWAY	Volume 2	315
H2	McINTOSH	RYAL	Volume 2	316
H2	McINTOSH	STIDHAM	Volume 2	317
H2	MUSKOGEE	BOYNTON-MOTON	Volume 2	320
H2	MUSKOGEE	BRAGGS	Volume 2	321
H2	MUSKOGEE	WAINWRIGHT	Volume 2	328
H2	NOBLE	BILLINGS	Volume 2	331
H2	OKFUSKEE	BEARDEN	Volume 2	338
H2	OKFUSKEE	BOLEY	Volume 2	339
H2	OKFUSKEE	MASON	Volume 2	341
H2	OKFUSKEE	PADEN	Volume 2	343
H2	OKMULGEE	SCHULTER	Volume 2	366
H2	OSAGE	AVANT	Volume 2	370
H2	OSAGE	BOWRING	Volume 2	372
H2	OSAGE	McCORD	Volume 2	374
H2	OSAGE	OSAGE HILLS	Volume 2	375
H2	OSAGE	SHIDLER	Volume 2	378
H2	OSAGE	WYNONA	Volume 2	380
H2	OTTAWA	TURKEY FORD	Volume 2	386
H2	PAWNEE	JENNINGS	Volume 2	389
H2	PITTSBURG	HAYWOOD	Volume 2	403
H2	PITTSBURG	PITTSBURG	Volume 2	408
H2	PONTOTOC	PICKETT-CENTER	Volume 2	416
H2	POTTAWATOMIE	ASHER	Volume 2	420
H2	POTTAWATOMIE	EARLSBORO	Volume 2	423
H2	POTTAWATOMIE	PLEASANT GROVE	Volume 2	429
H2	POTTAWATOMIE	WANETTE	Volume 2	433
H2	PUSHMATAHA	ALBION	Volume 2	434
H2	PUSHMATAHA	MOYERS	Volume 2	437
H2	PUSHMATAHA	NASHOBA	Volume 2	438
H2	PUSHMATAHA	TUSKAHOMA	Volume 2	440
H2	ROGER MILLS	SWEETWATER	Volume 2	445
H2	SEMINOLE	BUTNER	Volume 2	456
H2	SEMINOLE	JUSTICE	Volume 2	457
H2	SEMINOLE	PLEASANT GROVE	Volume 2	460
H2	SEMINOLE	SASAKWA	Volume 2	461
H2	SEQUOYAH	BELFONTE	Volume 2	466
H2	SEQUOYAH	MARBLE CITY	Volume 2	472
H2	TEXAS	HARDESTY	Volume 2	488
H2	TEXAS	OPTIMA	Volume 2	490
H2	TEXAS	TYRONE	Volume 2	493
H2	TEXAS	YARBROUGH	Volume 2	494
H2	TILLMAN	DAVIDSON	Volume 2	495
H2	WASHITA	WASHITA HEIGHTS	Volume 2	525

Page intentionally left blank.

APPENDIX C



Breakdown of Oklahoma Cost Accounting System (OCAS) Codes Included in each of the ALL FUNDS Expenditure Areas

1) INSTRUCTION INSTRUCTION (1000 Series)

2) STUDENT SUPPORT SUPPORT SERVICES (2000 Series)

SUPPORT SERVICES - STUDENTS (2100)

3) INSTR. SUPPORT SUPPORT SERVICES (2000 Series)

SUPPORT SERVICES - INSTRUCTIONAL STAFF (2200)

4) DISTRICT ADMIN. SUPPORT SERVICES (2000 Series)

SUPPORT SERVICES - GENERAL ADMINISTRATION (2300)

5) SCHOOL ADMIN. SUPPORT SERVICES (2000 Series)

SUPPORT SERVICES - SCHOOL ADMINISTRATION (2400)

6) DISTRICT SUPPORT SUPPORT SERVICES (2000 Series)

CENTRAL SERVICES (2500)

OPERATION AND MAINTENANCE OF PLANT SERVICES (2600)

STUDENT TRANSPORTATION SERVICES (2700)

7) **DEBT SERVICE** OTHER USES (5000 Series)

DEBT SERVICE (5100)

8) OTHER OPERATION OF NON-INSTRUCTIONAL SERVICES (3000 Series)

CHILD NUTRITION PROGRAMS OPERATIONS (3100)

ENTERPRISE OPERATIONS (3200)

COMMUNITY SERVICES OPERATIONS (3300)

FACILITIES ACQUISITION AND CONSTR. SERVICES (4000 Series)

LAND ACQUISITION SERVICES (4200)

LAND IMPROVEMENT SERVICES (4300)

ARCHITECTURE AND ENGINEERING SERVICES (4400)

EDUCATIONAL SPECIFICATION DEVELOPMENT SERVICES (4500)

BUILDING ACQUISITION AND CONSTRUCTION SERVICES (4600)

BUILDING IMPROVEMENT SERVICES (4700)

OTHER USES (7000 Series)

SCHOLARSHIPS (7100)

STUDENT AID (7200)

STAFF AWARDS (7300)

WORKER'S COMPENSATION CLAIMS (7400)

TORT LIABILITY CLAIMS (7500)

MEDICAL CARE CLAIMS (7600)

FLEX BENEFITS (7700)

LONG-TERM DISABILITY (LTD) CLAIMS (7800)

OTHER USES (7900)